DEPARTMENT OF THE ARMY PROGRAMMATIC GENERAL PERMIT STATE OF MARYLAND MDSPGP-6 TABLE OF CONTENTS

I.	Aut	norities:		4	
Α			I Authorities:		
B.		State Authorities:			
			ctivities:		
Α		•	es Authorized by the MDSPGP-6:		
В			es Not Authorized by the MDSPGP-6:		
C	; .		I Permit Review Categories:	6	
).		s for Category B Review:		
Е			te Corps Permit Review:		
III.	App	olication	Procedures:	8	
Α		Federa	I, State, and Local Approvals:	5	
В		MDSP	GP-6 Verification Procedures (when an application is required):	9	
	1.	Catego	ry A (Corps Review Not Required):	9	
	2.	Catego	ry B (Corps Review Required):	10	
	3.	Agency	/ Objection:	11	
	4.	Alterna	te Corps Permit Review:	11	
	5.	Corps	Discretionary Authority:	12	
IV.	MD	MDSPGP-6 Categories			
Α	٠.	Descrip	otion of MDSPGP-6 Authorized Activities:	12	
	1.	Catego	ry A and Category B Activities:	12	
	а) Boa	ting and Navigation-Related Projects, Structures, and Activities:	12	
		a(1)	Channel and Harbor Navigation Aids:	12	
		a(2)	State Regulatory Markers:	12	
		a(3)	Piers:	12	
		a(4)	Marina/Community Piers Reconfiguration:	16	
		a(5)	Boat Ramp Construction, Repair, and Expansion:	16	
		a(6)	Mooring Buoys:	18	
		a(7)	Structures in Fleeting and Anchorage Areas:	18	
		a(8)	Temporary Recreational Structures:	19	
		a(9)	Maintenance Dredging of Previously Authorized Dredged Areas in Tidal Waters:	19	
		a(10)	New Minor Dredging in Tidal Waters:	21	
	b) Rep	pair and Maintenance Activities:	22	
		b(1)	General Maintenance:	22	
		b(2)	Armoring Bridges, Causeways, and Culverts:	24	
		b(3)	Bulkhead Repair or Replacement, including Stone Toe Protection:	26	

	b(4)	Maintenance of Tidal Roadside Ditches:	27		
	b(5)	Maintenance of Tidal Roadside Ditches:	28		
	b(6)	Culvert Pipe Grouting/Sealing and Joint Repairs:	29		
C	c) Und	derground and Overhead Utility Line Activities:	30		
	c(1)	Utility Lines:	30		
	c(2)	Foundations for Overhead Utility Line Towers, Poles, and Anchors:	32		
	c(3)	Utility Access Roads:	33		
d	d) Line	ear Transportation Activities:	35		
е	e) Fill	Activities:	36		
	e(1)	Minor Nontidal Fills:	36		
	e(2)	Agricultural Activities:	37		
	e(3)	Soil Investigations, Scientific Measurement Devices, and Survey Activities:	38		
	e(4)	Dry Fire Hydrants:	39		
	e(5)	Clearing Debris and Windfalls:	40		
	e(6)	Reserved	41		
	e(7)	Temporary Construction, Access, Stream Diversions, and Dewatering for Construction:	41		
	e(8)	Outfall Structures and Associated Intake Structures:	42		
	e(9)	Residential, Commercial, and Institutional Development Activities:	42		
	e(10)	New Stormwater Management Facilities:	45		
	e(11) Compe	Aquatic Habitat Restoration, Enhancement, and Establishment Activities associated with ensatory Mitigation Requirements for Aquatic Resource Impacts Authorized under the MDSPC	GP-6		
f	,	oreline and Stream Bank Stabilization Activities:			
	f(1)	New Tidal Revetments and Tidal Shoreline Erosion Control Structures Other than Revetment			
	f(2)	Living Shorelines/Beach Nourishment:			
	f(3)	New Bulkheads, including Stone Toe Protection:			
	f(4)	Nontidal Bank Stabilization Activities:			
g		urn Water from Upland Contained Disposal Areas:			
	•	/ate Landowner Oyster Gardening:			
	Alternate Corps Permit Review:				
VII. General Conditions:					
VIII. Dui		Authorization:			
A.		on of Authorization:			
1.		on of MDSPGP-6 Authorization and Expiration Date:			
2.		ather Provision for Expiring MDSPGP-6:			
В.		usly Authorized Activities:			
C.	_	es to State Statutes, Regulations, or General Permits:			
D.	Reporting and Evaluation:				

DEPARTMENT OF THE ARMY PROGRAMMATIC GENERAL PERMIT STATE OF MARYLAND

The Baltimore District of the U.S. Army Corps of Engineers (Corps) hereby issues the Maryland State Programmatic General Permit-6 (MDSPGP-6) for certain activities in waters of the United States, including wetlands and navigable waters, within the State of Maryland except: Back Creek (of the Chesapeake and Delaware Canal), east of a line extending from Welch Point to Courthouse Point to the Delaware line and to the Second Street Bridge to the south; Herring Creek east of the line extending from Welch Point to Courthouse Point to the dam that crosses Herring Creek; and Long Branch to the Boat Yard Road Bridge to the north, including adjacent and contiguous jurisdictional wetlands to these tidal waterways. These excepted areas within Maryland waters identified above fall within the Corps Philadelphia District's regulatory geographic boundaries.

I. AUTHORITIES:

A. FEDERAL AUTHORITIES:

- 1. Section 10 of the Rivers and Harbors Act of 1899 (33 United States Code [U.S.C.] 401 and 403).
- 2. Section 404 of the Clean Water Act (CWA) (33 U.S.C. 1344).
- 3. Pursuant to Section 404 of the CWA and Section 10 of the Rivers and Harbors Act, the Corps has the authority to issue general permits, which can operate in conjunction with a State regulatory program that protects the aquatic environment in a manner equivalent to the Department of the Army (DA) regulatory program, provided that the activities authorized under the general permit are similar in nature and result in no more than minimal individual or cumulative adverse effects on the aquatic environment.
- 4. Upon the recommendation of the Chief of Engineers, and under the provisions of Section 404 of the CWA, as amended (33 U.S.C. 1344), and Section 10 of the Rivers and Harbors Act of 1899 (33 U.S.C. 403), the Secretary of the Army hereby authorizes the discharge of dredged or fill material or the placement of structures into waters of the United States including wetlands and navigable waters. These discharges and structures must comply with all terms and conditions identified in the MDSPGP-6.

B. STATE AUTHORITIES:

- 1. Nontidal Wetlands Protection Act, Annotated Code of Maryland, Environment Article, Section 5-901, et Seq.;
- 2. Appropriation or Use of Waters, Reservoirs, and Dams, Annotated Code of Maryland, Environment Article, Section 5-501 et Seq.;
- 3. Wetlands and Riparian Rights, Annotated Code of Maryland, Environment Article, Section 16-101;
- 4. Water Pollution Control, Annotated Code of Maryland, Environment Article, Sections 9-313 through 9-323; and

5. All other applicable regulations.

II. SCOPE OF ACTIVITIES:

A. ACTIVITIES AUTHORIZED BY THE MDSPGP-6:

This MDSPGP-6 applies to the discharge of dredged or fill material and/or the placement of structures into waters of the United States as regulated by Section 404 of the CWA and/or Section 10 of the Rivers and Harbors Act of 1899. Activities authorized by the MDSPGP-6 must be components of a single and complete project, including all attendant features both temporary and permanent, which individually and cumulatively result in no more than minimal adverse environmental impacts. Activities authorized under the MDSPGP-6 require compliance with all terms and conditions of the MDSPGP-6, including general conditions, activity-specific impact thresholds, and descriptions set out further herein. In addition, the Corps may add project-specific conditions to ensure that the adverse environmental effects are no more than minimal. These can include permit conditions such as time-of-year restrictions, use of best management practices, or compensatory mitigation requirements to offset authorized losses of waters of the United State so that the net adverse environmental effects are no more than minimal.

Unless a valid Approved Jurisdictional Determination (AJD) issued by the Corps is submitted with the application, all proposed project impacts to waters and/or wetlands are assumed to be jurisdictional, in accordance with Regulatory Guidance Letter 16-01. The applicant always retains the right to request an AJD for the project area and any applications containing a Jurisdictional Determination request shall be reported to the Corps as a Category B reporting activity.

As a condition of its use, the MDSPGP-6 requires project-specific review and verification in certain instances specified in the MDSPGP-6. Receipt of such verification does not eliminate the requirement that the activity must comply with all its terms and conditions to be authorized under the MDSPGP-6.

B. ACTIVITIES NOT AUTHORIZED BY THE MDSPGP-6:

- 1. Single and complete projects that have more than minimal individual and/or cumulative adverse environmental effects.
- 2. Single and complete projects that do not comply with the terms and conditions of the MDSPGP-6, which includes the terms, conditions, and impact thresholds and requirements specific to each listed category of activities.
- 3. Instances where EPA's Regional Administrator has notified the District Engineer and applicant in writing that he is exercising his authority under Section 404(c) of the CWA to prohibit, deny, restrict, or withdraw the use for specification, of any defined area for the discharge of dredged or fill material at the proposed site.
- 4. Activities that have been denied State authorization pursuant to the Maryland Nontidal Wetlands Protection Act or the Tidal Wetlands Act, or the Waterway Construction Act, or have been denied Water Quality Certification (WQC) or a Coastal Zone Consistency (CZC) determination. Activities that have been previously denied DA authorization under Section 10 of the Rivers and Harbors Act of 1899 and/or Section 404 of the CWA also are not authorized by the MDSPGP-6 without prior review and approval under the appropriate category of the MDSPGP-6, as determined by the Corps. Proposed activities that have not themselves been denied one of these authorizations, but are part of the same project or that occur on the same property as the denied project, may not be authorized by the MDSPGP-6 without prior approval by the Corps.
- 5. Activities that were initiated prior to the issuance of the MDSPGP-6 without proper Corps

authorization or without notification and approval by the State until such time as the enforcement action is resolved or the Corps determines that the activity may proceed independently without compromising the enforcement action.

c. GENERAL PERMIT REVIEW CATEGORIES:

Under the MDSPGP-6, activities may qualify for the following:

- Category A: Corps review is not required for activities described in the specific MDSPGP-6 Category A Impact Limits and Requirements in Section IV.B Description of MDSPGP-6 Authorized Activities. To be eligible for authorization under Category A, activities must meet the Category A activity-specific impact limits and conditions and the General Conditions of the MDSPGP-6. Submittal of a Federal/State Joint Permit Application to the Maryland Department of the Environment (MDE) may or may not be required for verification of a MDSPGP-6 Category A activity. If the terms of a Category A activity states that "No application is required for Corps authorization", the applicant does not need to submit an application for written Corps verification for the Category A MDSPGP-6 activity as long as all terms and activity-specific conditions of the Category A activity and the General Conditions of the MDSPGP-6 are met. See specific MDSPGP-6 activity for further instructions. The permittee must comply with other applicable federal laws..
- Category B: Corps review is required for Category B activities, as described in the specific MDSPGP-6 Category B Impact Limits and Requirements in Section IV.B Description of MDSPGP-6 Authorized Activities and Section II.D Triggers for Category B Review of this general permit. The Corps will evaluate these proposed activities on a case-by-case basis to determine whether the activities comply with the terms and conditions of the Category B activity-specific impact limits and conditions and the General Conditions of the MDSPGP-6. The Corps will coordinate Category B activities with appropriate Federal and state agencies concerning the proposed activity's compliance with the terms and conditions of the MDSPGP-6 and the need for mitigation to reduce the activity's adverse environmental effects so that they are no more than minimal.

Submittal of a Federal/State Joint Permit Application is required for all Category B activities, and written approval from the Corps must be received. Corps case-by-case review of a reporting Category B activity may result in the Corps adding activity-specific special conditions to MDSPGP-6 authorizations to ensure that the adverse environmental effects are no more than minimal. These can include permit conditions such as time-of-year restrictions, the use of best management practices, or compensatory mitigation requirements to offset authorized losses of jurisdictional waters and wetlands so that the net adverse environmental effects are no more than minimal. Activity-specific special conditions may also be added by the Corps to the MDSPGP-6 Category B verification for compliance with the National Historic Preservation Act, the Endangered Species Act, or other federal laws after consultation with the appropriate agencies.

Projects ineligible for Category A may alternatively qualify for Category B or alternate Corps permit review procedures. The impact thresholds for Categories A and B are defined for each activity authorized under the MDSPGP-6. This MDSPGP-6 does not affect the alternate Corps permit review procedures or activities exempt from Corps regulation.

D. TRIGGERS FOR CATEGORY B REVIEW:

The following situations list the criteria that require notification to the Corps via the Federal/State Joint Permit Application and review as a reporting Category B activity. Application must be submitted to MDE for Corps authorization. The applicant shall not begin the project until notified by the Corps in writing that the project may proceed under the MDSPGP-6 with any special conditions imposed by the Corps:

1. A project that does not meet the activity-specific impact limits and requirements of any activity

- described in Category A.
- 2. Proposed construction that will occur along and/or within 150 feet of the horizontal limits of a Federal navigation project. A Federal Navigation Channel Map is provided in the appendix of this permit or http://www.nab.usace.army.mil/Missions/CivilWorks/NavMaps.aspx. Please see the Baltimore District's webpage to view the Baltimore District Minimum Setback Guidance for Structures Along Federally Authorized Channels: https://www.nab.usace.army.mil/Portals/63/docs/Regulatory/Pubs/spn11-17.pdf. There may be circumstances relative to a specific project which would require that it be reviewed under alternate Corps permit review procedures rather than as a MDSPGP-6. Application must be submitted to MDE for Corps authorization.
- 3. Construction of a project that is proposed in or adjacent to any proposed or existing Federally authorized civil works project ("USACE project") other than a Federal navigation project requiring Section 408 permission and/or review from the Corps pursuant to 33 U.S.C. 408.
- 4. A project that is grandfathered by the State from MDE's permit requirements, that would otherwise meet the requirements for Category A review, but that are grandfathered from MDE's permit requirements. Additionally, there may be circumstances relative to a specific project which would require that it be reviewed under alternate Corps permit review procedures rather than as a MDSPGP-6. Application must be submitted to the Corps for authorization;
- 5. A project that requires an application submittal for written Corps authorization under Section 10 and/or 404 and that is exempt from MDE's permit requirements or not regulated under applicable State law. Additionally, there may be circumstances relative to a specific project which would require that it be reviewed under alternate Corps permit review procedures rather than as a MDSPGP-6. Application must be submitted to Corps for authorization.
- 6. A project that have been denied State authorization pursuant to the Maryland Nontidal Wetlands Protection Act, the Tidal Wetlands Act, or the Waterway Construction Act, or that have been denied WQC or a CZC Certification. This activity also applies to Category A projects that have been previously denied DA authorization under Section 10 of the Rivers and Harbors Act of 1899 and/or Section 404 of the CWA. This activity also applies to projects that have not themselves been denied one of these authorizations, but that are part of a project that has been denied. Projects that exceed the Category A individual activities' impact limits and requirements and that have been denied one of these authorizations, or that are part of a project that has been denied, will be reviewed under Category B, or alternate Corps permit review procedures, as appropriate. Application must be submitted to MDE for Corps authorization.
- 7. A project that is a violation of Section 404 of the CWA and/or Section 10 of the Rivers and Harbors Act of 1899 is only required for after-the-fact permit applications that exceed Category A thresholds or when specifically requested by the Corps.
- 8. A project that may have effects to Essential Fish Habitat (EFH) and requires consultation under Section 305(b)(2) of the Magnuson-Stevens Fishery Conservation and Management Act.;
- 9. A project that might require additional consultation under Section 106 of the National Historic Preservation Act due to the potential to cause effects to any historic properties listed, determined to be eligible for listing, or potentially eligible for listing on the National Register of Historic Places, including previously unidentified properties. The application must state which historic properties might have the potential to be affected by the proposed work or include a vicinity map indicating the location of the historic properties or the potential for the presence of historic properties. Assistance regarding information on the location of or potential for the presence of historic resources can be sought from the Maryland Historical Trust (MHT) and the National Register of Historic Places. Prior to commencing work, prospective permittees for activities that do not require an application

- submittal should coordinate with the MHT concerning the potential for the presence of historic properties that may be affected by the proposed activity.
- 10. A project that might affect any federally listed threatened or endangered species or a species proposed for such designation, as identified under Section 7 of the Federal Endangered Species Act (ESA), or which will destroy or adversely modify the designated critical habitat of such species. The application must include the name(s) of the endangered or threatened species that may be affected by the proposed work or that utilize the designated critical habitat that may be affected by the proposed work. Prior to commencing work, prospective permittees for activities that do not require an application submittal should obtain information on the location of federally listed threatened and endangered species and their critical habitat from the offices of the U.S. Fish and Wildlife (USFWS) and National Marine Fisheries Service or their websites at: http://www.fws.gove/chesapeakebay/EndSppWeb/ProjectReview/index.html and https://www.greateratlantic.fisheries.noaa.gov/protected/section7/guidance/maps/index.html , respectively.
- 11. Any activity that involves temporary fill in place greater than one year or does not meet culvert countersinking general condition requirements require a Category B review (See General Conditions 31. Removal of Temporary Fill Structures and mats and 34. Countersinking Pipes and Culverts).

E. ALTERNATE CORPS PERMIT REVIEW:

Activities that require DA authorization, but that do not comply with the conditions, terms, and limitations of the MDSPGP-6 herein do not qualify for this MDSPGP-6 and will require separate DA authorizations/permits. A completed Federal/State Joint Permit Application Form must be submitted to MDE for Corps evaluation under alternate Corps permit review procedures. Individual WQC and CZC concurrence are required where applicable from the State of Maryland before Corps permit issuance.

III. APPLICATION PROCEDURES:

Applicants who propose regulated activities must complete the Federal/State Joint Permit Application Form (application) in accordance with the application instructions, unless indicated otherwise. The application must include a delineation of any potential aquatic resources such as wetlands, other special aquatic sites, and other waters, including lakes and ponds, perennial, intermittent, and ephemeral streams, ditches, impoundments, and basins on the project site. The delineation of wetland boundaries shall be accomplished in accordance with the current Federal manual for identifying jurisdictional wetlands and in accordance with appropriate guidance issued by the Corps. The delineation of Submerged Aquatic Vegetation (SAV) boundaries shall be accomplished by utilizing composite mapping of the five (5) most recent years of verified SAV data (derived from the Virginia Institute of Marine Science (VIMS) aerial surveys located

athttps://www.vims.edu/research/units/programs/sav/access/maps/index.php or locations of SAV otherwise identified from approved ground-truthed SAV surveys conducted during the growing season). Applicants must submit the complete permit application to the Regulatory Services Coordination Office, Water Management Administration, Maryland Department of the Environment. General information and application forms can be obtained by calling the Regulatory Services Coordination Office at 1-800-876-0200. The application can also be printed from MDE's web site:

http://www.mde.state.md.us/programs/Water/WetlandsandWaterways/PermitsandApplications/Pages/Programs/WaterPrograms/Wetlands_Waterways/permits_applications/index.aspx. The complete application should be submitted by the applicant to the Regulatory Services Coordination Office at the earliest possible date. Submission of an application for Corps verification is not required for certain activities identified in Category A of the MDSPGP-6 Authorized Activity Index (Section IV.A.). All terms and conditions of the MDSPGP-6 still apply to these activities.

In reviewing the application materials for the proposed activity, the Corps will determine whether the activity authorized by the MDSPGP-6 will result in more than minimal individual or cumulative adverse environmental effects or may be contrary to the public interest. Compensatory mitigation at a minimum one-for-one ratio will be required for all wetland losses that exceed 5,000 square feet and stream losses that exceed 200 linear feet and that

require an application submittal for Corps authorization, unless the Corps determines in writing that either some other form of mitigation would be more appropriate or the adverse effects of the proposed activity are minimal, and provides a project-specific waiver of this requirement. If the proposed activity requires an application submittal for Corps authorization and will result in a loss greater than 5,000 square feet of wetlands and/or 200 linear feet of stream channel, the project applicant is responsible for submitting an appropriate compensatory mitigation proposal with the application, unless a project-specific waiver is granted. For wetland losses of 5,000 square feet and stream losses of 200 feet or less that require an application submittal for Corps authorization, the Corps may determine on a case-by-case basis that compensatory mitigation is required to ensure that the activity results in minimal adverse effects on the aquatic environment. The Corps will consider the proposed compensatory mitigation the applicant has included in the proposal in determining whether the net adverse environmental effects to the aquatic environment of the proposed work are minimal. The compensatory mitigation proposal may be either conceptual or detailed. If the Corps determines that the activity complies with the terms and conditions of the MDSPGP-6 and that the adverse effects on the aquatic environment are minimal, after considering the mitigation, the Corps will notify the permittee and include any conditions the Corps deems necessary. When mitigation is required, no work in waters of the United States may occur until the Corps has approved a specific compensatory mitigation plan.

A. FEDERAL, STATE, AND LOCAL APPROVALS:

Applicants are responsible for ensuring that all required Federal, State and local licenses, permits, and approvals are obtained for projects authorized under the MDSPGP-6. This MDSPGP-6 may authorize projects that are not regulated by the State of Maryland, but may be regulated by the Corps. Required authorizations include, but are not limited to, the following State approvals, issued by the MDE, as applicable, which must be obtained or waived in order for the MDSPGP-6 authorization to be valid:

- 1. Nontidal Wetlands authorization.
- 2. Waterway Construction authorization.
- 3. Tidal Wetlands authorization.
- 4. Water Quality Certification.
- 5. Coastal Zone Consistency.

B. MDSPGP-6 VERIFICATION PROCEDURES (WHEN AN APPLICATION IS REQUIRED):

1. CATEGORY A (CORPS REVIEW NOT REQUIRED):

Permit applications are reviewed by MDE in accordance with their review procedures and the MDSPGP-6 procedures. Category A activity-specific thresholds are based on impacts for the overall project. If MDE determines that the project qualifies as a Category A activity, MDE will attach verification of the applicability of the MDSPGP-6 to the state authorization.

Certain MDSPGP-6 Category A activities may require a public notice under State regulations (e.g., the project is proposing permanent impacts to nontidal wetlands greater than 5,000 square feet, the project is located in Use III or IV waters or other sensitive habitats identified by State law or regulation). Under these circumstances, MDE will place the project on State public notice, in response to which the Corps may either provide comments, or invoke discretionary authority to require an alternate Corps permit review because of concerns for the aquatic environment or for any other public interest factor. At the conclusion of MDE's review, MDE will provide written verification to the applicant that the activity is eligible for authorization under the MDSPGP-6 and the work can proceed as a Category A activity, provided all required State and local authorizations are obtained and the Corps is not requiring an alternate Corps permit review.

2. CATEGORY B (CORPS REVIEW REQUIRED):

Applications for projects identified as Category B activities will be forwarded to the Corps for review. The Corps' determination of eligibility under the MDSPGP-6 will be based on the impacts of each single and complete project. The Corps will coordinate with appropriate federal and state resource agencies (EPA, NMFS-Habitat Conservation Division (NMFS-HCD), NMFS-Protected Resource Division (NMFS-PRD), FWS, MHT, Tribal Nations, MDE, Maryland Department of Natural Resources (DNR), and U.S. Coast Guard (USCG)) to determine eligibility for verification under MDSPGP-6.

The Corps will provide EPA, NMFS-HCD, NMFS-PRD, FWS, MHT, MDE, DNR, and USCG (the resource agencies), if appropriate, coordination notices for a 15-day review to comment upon whether authorization of the proposed projects under the MDSPGP-6 is appropriate. The resource agencies will provide their comments and recommendations, if any, to the Corps, with a copy to MDE. The resource agencies may request an extension of the 15-day comment period, provided the extension is requested within the 15-day comment period. The resource agencies may provide project-specific objections to authorizing the proposed work under the MDSPGP-6 due to its impact on the aquatic environment or provide recommendations for special conditions, within their area of expertise and/or authority, to be included in the MDSPGP-6 verification. The Corps will coordinate with Tribal Nations in accordance with the Baltimore District's tribal coordination processes.

For those Category B projects that may adversely affect EFH, the Corps will provide NMFS a 30-day coordination notice, including an EFH assessment and project plans. Formal notification to NMFS will occur when NMFS receives the coordination notice from the Corps on the project. NMFS will provide EFH conservation recommendations as comments to this 30-day coordination notice to the Corps, with a copy to MDE. Conservation recommendations made by NMFS will generally be included as a MDSPGP-6 permit requirement by the Corps. If the EFH coordination and consultation requirements cannot be resolved under the MDSPGP-6 process, the applicant will be notified in writing that an alternate Corps permit review process is required for the project.

The Corps will fully consider agency comments received concerning the proposed activity's compliance with the terms and conditions of the MDSPGP-6, including the need for compensatory mitigation to ensure that the net adverse environmental effects of the proposed activity are no more than minimal. After completion of the Corps review, the Corps will make one of the following determinations:

- a. Project is eligible for authorization under the MDSPGP-6;
- b. Specific modifications or conditions, such as submission of a mitigation plan to reduce the adverse environmental effects so that they are no more than minimal, are necessary to qualify for authorization under the MDSPGP-6; or
- c. Project is ineligible for authorization under the MDSPGP-6 and, therefore, requires an alternate Corps permit review process.

When the Corps has made its determination, it will notify MDE and the applicant. The project applicant must not begin work until ONE of the following notifications has occurred:

- The Corps provides written verification to the applicant that the activity is eligible for authorization
 under the MDSPGP-6 and that work can proceed as a Category B activity, provided all required
 State and local authorizations are obtained. Notwithstanding any such verification, the activities
 must still comply with all the terms and conditions of the MDSPGP-6, including the activity-specific
 impact limits and requirements identified in the Description of MDSPGP-6 Authorized Activities,
 and any special conditions imposed by the Corps.
- Where the Corps determines that mitigation is required to ensure no more than minimal adverse environmental effects, the Corps provides written verification to the applicant that the activity is eligible for authorization under the MDSPGP-6 with activity-specific conditions that state the required mitigation. The authorization will include the necessary conceptual or detailed mitigation

plan that would reduce the adverse environmental effects so that they are no more than minimal. When compensatory mitigation is required, no work in waters of the United States may occur until the Corps has approved a specific mitigation plan.

- The Corps may provide written notice to the applicant that the proposed work interferes with a Federally authorized civil works project, which includes Federal navigation projects. The Corps will coordinate with the applicant in order for the applicant to avoid the interference. Should the project be revised to avoid the interference, the applicant will be provided written verification that the activity is eligible for authorization under the MDSPGP-6. At that time, work can proceed, provided all required State and local authorizations are obtained. Notwithstanding any such verification, the activities must still comply with all the terms and conditions of the MDSPGP-6, including activity-specific impact limits and requirements identified in the Description of MDSPGP-6 Authorized Activities, and any special conditions imposed by the Corps. If the project is not modified, the applicant will be notified in writing that an alternate Corps permit review process is required.
- The Corps or MDE may provide notice to the applicant that the proposed work may adversely affect EFH. The Corps will coordinate with the applicant in order for the applicant to implement EFH conservation recommendations detailing measures for avoiding, mitigating, or offsetting the impact of the activity on EFH. Conservation recommendations made by NMFS will generally be included as a MDSPGP-6 permit requirement by the Corps, and the applicant will be provided written verification that the activity is eligible for authorization under the MDSPGP-6. Work can proceed, provided all required State and local authorizations are obtained. Notwithstanding any such verification, the activities must still comply with all the terms and conditions of the MDSPGP-6, including the activity-specific impact limits and requirements listed in the Description of MDSPGP-6 Authorized Activities, and any special conditions imposed by the Corps. If the EFH coordination and consultation requirements cannot be resolved under the MDSPGP-6 process, the applicant will be notified in writing that an alternate Corps permit review process is required for the project.
- The Corps may provide notice to the applicant that the proposed work may affect Federally listed threatened or endangered species or their critical habitat and Section 7 consultation would then be required.
- The Corps may provide notice to the applicant that the proposed work may affect historic properties and/or it appears that further project modifications will be necessary to minimize or avoid impacts to historic resources or mitigate impacts to historic resources.
- Otherwise, the Corps will provide written notice to the applicant and MDE that an alternate Corps permit review process is required.

3. AGENCY OBJECTION:

The Federal resource agencies (FWS, EPA, or NMFS) may object to authorizing a proposed project under the MDSPGP-6 and request a specific project be evaluated under individual permit procedures within the 15--day agency notification (or 30-day EFH review and comment period for NMFS). The Corps will consider any comments from the Federal agency concerning the proposed activity's compliance with the terms and conditions of the MDSPGP-6 and the need for avoidance and minimization to reduce the project's adverse environmental effects to a minimal level. If the Corps agrees that an individual permit review of the project is appropriate, the Corps will notify MDE and the applicant

4. ALTERNATE CORPS PERMIT REVIEW:

When a project is ineligible under the terms and conditions of the MDSPGP-6, the Corps will notify MDE and the applicant that the project will require further evaluation under an alternative permit review procedure. All information submitted by the applicant for the MDSPGP-6 review will be used to initiate review by the Corps for the alternate permit. Additional information may be requested to complete the review.

5. CORPS DISCRETIONARY AUTHORITY:

The Corps retains discretionary authority on a case-by-case basis to require a Corps Individual Permit review for any project based on concerns for the aquatic environment or for any other factor of the public interest. This authority may be invoked for projects with cumulative environmental impacts that may be more than minimal, or if there is a special resource or concern associated with a particular project.

IV. MDSPGP-6 CATEGORIES

A. DESCRIPTION OF MDSPGP-6 AUTHORIZED ACTIVITIES:

1. CATEGORY A AND CATEGORY B ACTIVITIES:

The following activities are authorized under the MDSPGP-6 provided the proposed regulated activities comply with all terms, general conditions, best management practices, and processing procedures identified and required by the MDSPGP-6 and the following applicable Category A and Category B activity-specific description(s) and requirement(s). NOTE - Any required application is to be submitted to MDE's Regulatory Services Coordination Office. In the following Authorized Activities, this has been abbreviated as MDE.

a) BOATING AND NAVIGATION-RELATED PROJECTS, STRUCTURES, AND ACTIVITIES:

a(1) Channel and Harbor Navigation Aids:

Authorizes placement of aids to navigation and regulatory markers in navigable waters of the United States, including nontidal navigable waters of the United States, e.g., Potomac and Susquehanna Rivers, etc. (Section 10).

(a) Category A Impact Limits and Requirements:

- (i) No application is required for Corps authorization.
- (ii) Channel and harbor navigation aids must be approved by, and installed in accordance with, the requirements of the USCG (see 33 CFR, chapter I, subchapter C, part 66).
- (b) Category B Impact Limits and Requirements:

See Section III.B.2 for when an application is required to be submitted for Corps review.

a(2) State Regulatory Markers:

This activity authorizes placement, by the State of Maryland, of regulatory and informational markers that do not require approval by the USCG, in navigable waters of the United States, including nontidal navigable waters of the United States, e.g., Potomac and Susquehanna Rivers, etc. (Section 10).

(a) Category A Impact Limits and Requirements:

No application is required for Corps authorization.

(b) Category B Impact Limits and Requirements:

See Section III.B.2 for when an application is required to be submitted for Corps review.

a(3) Piers:

This activity authorizes private residential and commercial piers (e.g., piers associated with aquaculture) that are

not associated with marinas, and allows for the addition of boat lifts and personal watercraft (PWC) lifts to an existing authorized boat slip. This activity does not authorize marina piers, community piers, publicly-owned piers, or governmental piers. Compliance with the following design conditions are required for the entire pier project, including proposed work and existing, previously authorized structures. For example, a new platform is proposed to be added to an existing pier with an "L" head. The proposed work would meet Category A only if the total area of the new platform and the existing "L" head did not exceed 200 square feet. (Section 10) (Navigable waters of the United States, including nontidal navigable waters of the United States, e.g., Potomac and Susquehanna Rivers, etc.).

(a) Category A Impact Limits and Requirements:

- (i) This activity authorizes only 1 pier, 6 mooring piles, and up to 4 boat slips (with or without hoists or lifts for vessels of any type), and up to 2 additional personal water craft slips (with or without lifts), exclusively for personal watercraft, per property.
- (ii) This activity does not authorize marina piers, community piers, publicly-owned piers, or governmental piers (e.g., structures to be used by multiple residents of a condominium complex, members of a specific homeowners association, commercial piers, military piers, etc.).
- (iii) This activity does not authorize enclosed buildings or other structures. Enclosed buildings or other structures must be reviewed under Category B or alternate Corps permit review procedures, as appropriate.
- (iv) This activity does not authorize piers that exceed 100 feet in length over vegetated wetlands. Piers exceeding 100 feet in length over vegetated wetlands must be evaluated under Category B or alternate Corps permit review procedures, as appropriate.
- (v) Fixed open pile piers crossing unvegetated open waters must not exceed six (6) feet in width and must have decking constructed a minimum of four (4) feet above mean low water (MLW). Alternatively, fixed open pile piers crossing unvegetated open waters may have a width not to exceed five (5) feet and a minimum height of three (3) feet above MLW.
- (vi) If the pier is crossing areas of vegetated wetlands, it must not exceed 3 feet in width and must be constructed a minimum elevation of three (3) feet between the decking and the vegetated wetland ground elevation.
- (vii) Piers located in waters containing mapped SAV shown on composite mapping of the five most recent years of verified SAV data (derived from VIMS aerial surveys) must meet the following requirements to minimize shading of submerged aquatic vegetation (SAV):
 - a. Pier decking must be constructed a minimum of 4 feet above MLW and piers shall be no wider than three (3) feet.. Alternatively, piers four feet in width shall be constructed such that decking is a minimum of five feet above MLW.
 - No floating piers or auxiliary pier platforms shall be permitted in areas of mapped SAV structures
 - c. Vessels must be moored in water depths greater than four feet relative to MLW. If this is not possible, boat lifts must be used to minimize shading.
- (viii) The total area of all fixed and floating auxiliary pier platforms including "T" heads, "L" heads, and step down platforms must not exceed 200 square feet (not including the segment of the main pier section to which the platform is attached) and must not be

located over wetlands.

- (ix) Floating auxiliary structures authorized by this activity are limited to floating finger piers, including small floating personal water craft piers and platforms; and floating gangways provided the total square footage of these floating structures does not exceed 200 square feet for any one project
- (x) Pier platforms must not be constructed within the landward 50% of the main pier section except in canals where a parallel walkway may be constructed adjacent to an existing or proposed bulkhead.
- (xi) Platforms proposed adjacent to an existing or proposed bulkhead within a canal must be parallel to the bulkhead and must not exceed 6 feet in width.
- (xii) Finger piers or platforms must be constructed in a minimum depth of 2 feet of open water at Mean Low Water.
- (xiii) The project must not include more than 2 osprey poles per property.
- (xiv) The project must not include more than 2 three-pile dolphins.
- (xv) The pier must not include more than 2 three-foot-wide finger piers.
- (xvi) Piers must not extend within 100 feet of an MD DNR-approved water ski course.
- (xvii) The pier must not come within 20 feet of any marked or unmarked channel (area normally traversed by boats or areas of water commonly used for navigation) or within 150 feet of the horizontal limits of the near design edge (shown in the Navigation Setback Guidance) of a Federal navigation channel or within established local harbor lines.

(b) Category B Impact Limits and Requirements:

This activity authorizes piers that exceed design criteria of Category A and meet the activity-specific terms and conditions below and the General Conditions of this MDSPGP-6. Design criteria would include the single and complete project with both existing authorized and proposed aspects of the structure.

- (i) Only 1floating or fixed pier per property can be authorized under the MDSPGP--6.
- (ii) Piers must not exceed 8 feet wide, a 400-square-foot fixed or floating platform including Ts, Ls, and step down platforms, 8 mooring piles, 4 three-foot-wide finger piers, and/or create more than 10 slips, including boat lifts and personal water craft lifts.
- (iii) Whenever possible, piers shall be constructed to avoid vessel operation and pier shading in areas mapped by the VIMS to contain SAV in the previous five years of verified data. This can be achieved by locating fixed and/or floating piers outside of mapped SAV, minimizing pier width, increasing decking height above MLW, extending piers to deeper water, and/or mooring vessels in depths greater than four feet relative to mean low water. In instances where mooring vessels outside of mapped SAV is not practicable, the use of boat lifts should be considered to minimize damage and shading of SAV during vessel operation and mooring.

- (c) Requirements Applicable to Both Category A and Category B Activities:
- (i) Application must be submitted to MDE for Corps authorization.
- (ii) This activity does not authorize filling or dredging.
- (iii) Floating structures should be constructed so as to not rest on the bottom substrate during periods of low water. This can be achieved by locating the entire floating structure in water deeper than two feet relative to mean low water. If this is not possible, chocks, stoppers, or bracing should be employed.
- (iv) If the proposed structure(s) are being constructed for the purpose of boat mooring, sufficient water depths must exist to float the vessel at all stages of the tide or mean low water.
- (v) Authorization of the pier is based upon current water depths; propeller dredging is not authorized.
- (vi) It should not be presumed that this pier authorization predetermines, in any way, that future requests to dredge for navigational access would be similarly authorized. Any decision on future dredging proposals adjacent to this property will be based upon existing, historical, physical, and biological characteristics of the waterway, and will include consideration of water depths, submerged aquatic vegetation, consideration of any other aquatic resources present, or other factors that may be relevant.
- (vii) Whenever possible, construction of the pier/platform shall be conducted from uplands, open water, or from the structure itself.
- (viii) Construction mats or other temporary fills used as best management practices for placing equipment in wetlands are not authorized by this activity, however impacts associated with construction mats may be authorized under Category A of Section IV.B.1.e.(7), Temporary Construction Access, Stream Diversion, and Dewatering. If the project is ineligible for Category A, the single and complete project, including the proposed pier structure and temporary construction access, will be reviewed under Category B or alternate Corps permit review procedures, as appropriate.
- (ix) Auxiliary structures such as gazebos, tool sheds, etc., are not authorized by this MDSPGP-6 and will be reviewed under alternate Corps permit review procedures if they affect waters of the United States.
- (x) Alternate Corps permit review procedures are required for structures and floats associated with a new or previously unauthorized public, commercial marina, community, or governmental pier or boating facility. A boating facility is defined as those facilities that provide for a fee, rent, or sell mooring space, such as marinas, yacht clubs, boat clubs, boat yards, town facilities, "dockominiums," etc.
- (xi) Piers must not extend more than a distance of 25% of the width of the waterway, channelward of the mean high water shoreline and/or vegetated tidal wetland
- (xii) Finger piers must not exceed the proposed slip length.
- (xiii) Category B or alternate Corps permit review procedures are required for structures or floats that are located within the horizontal setback limits of a Corps Federal Navigation Project.

(xiv) Piers, auxiliary structures, floating docks, osprey poles, and/or mooring piles and boats moored thereto shall not extend into navigable channels marked either by the USCG or the USCG approved State system.

a(4) Marina/Community Piers Reconfiguration:

This activity authorizes reconfiguring an existing, previously authorized marina, community, or government pier, including construction of a boat lift and finger pier at an existing, previously authorized boat slip and under Category B, the construction of new boat slips within the existing marina/community pier footprint (Section 10) (Navigable waters of the United States, including nontidal navigable waters of the United States, e.g., Potomac and Susquehanna Rivers, etc.).

(a) Category A Impact Limits and Requirements:

- (i) This Category A activity does not authorize additional slips or dock spaces.
- (ii) This Category A activity authorizes the construction of boat lifts, finger piers, platforms, or other structures within existing, authorized boat slips.

(b) Category B Impact Limits and Requirements:

- (i) This Category B activity authorizes marina reconfigurations that propose additional
- (ii) This activity does not authorize construction of slips or dock spaces within the existing marina footprint.
- (iii) This activity does not authorize construction of more than two additional slips within the existing footprint.

(c) Requirements Applicable to Both Category A and Category B Activities:

- (i) Application must be submitted to MDE for Corps authorization.
- (ii) This activity does not authorize dredging.
- (iii) The reconfiguration may not increase the footprint (i.e., outer limits) of waters occupied by the existing community pier or marina structures/slips, etc.
- (iv) Alternate Corps permit review procedures are required for marina/community pier reconfigurations that propose an increase in the existing marina footprint and any new buildings on the pier.
- There must be no increase in channelward encroachment beyond existing piers and associated structures.
- (vi) This activity does not authorize construction of new buildings on piers.

a(5) Boat Ramp Construction, Repair, and Expansion:

This activity authorizes discharges of dredged or fill material and the construction of structures such as wing walls and access piers associated with construction of new boat ramps and the repair and expansion of existing boat ramps (Sections 10 and 404; all waters of the United States).

(a) Category A Impact Limits and Requirements:

- (i) The boat ramp must not exceed 12 feet in width.
- (ii) The boat ramp must not extend more than 30 feet channelward of the mean high/ordinary high water shoreline or further than a water depth of -3.0 feet at mean low water, whichever is less.
- (iii) Boat ramps and associated discharges must not be placed in special aquatic sites, including wetlands.
- (iv) Access piers must not exceed 5 feet in width.
- (v) Fixed access piers must be constructed a minimum of 3 feet above the mean low water level.
- (vi) Pile driving activities authorized under Category A must utilize pile driving methods identified in Section VII.B.4.c.i.

(b) Category B Impact Limits and Requirements:

- (i) The boat ramp must not exceed 35 feet in width.
- (ii) The boat ramp must not extend more than 25% of the width of the waterway or further than a water depth of -3.0 feet at mean low water, whichever is less.
- (iii) The discharge of concrete, rock, crushed stone or gravel into forms, or in the form of pre-case concrete planks or slabs into waters of the United States must not exceed 50 cubic yards.
- (iv) All boat ramps and associated discharges must be designed to eliminate or minimize impacts to special aquatic sites, to include wetlands.

- (i) Application must be submitted to MDE for Corps authorization.
- (ii) This activity authorizes the discharge of concrete, rock, crushed stone, or gravel into forms, or placement of pre-cast concrete planks or slabs, or other suitable material (e.g., timber) within the limits of the boat ramp only (e.g., for bedding). This material may be placed over base materials which must be crushed stone, gravel, or other suitable material.
- (iii) Excavation must be limited to the area necessary for site preparation.
- (iv) This activity does not authorize dredging to provide access to the boat ramp.
- (v) This activity does not authorize use of unsuitable material or materials not structurally sound.
- (vi) Alternate Corps permit review procedures are required for boat ramps that may cause more than a minimal adverse effect on navigation.
- (vii) Authorization of the boat ramp and associated piers is based upon current water depths; propeller dredging is not authorized.

- (viii) This activity authorizes a maximum of two access piers associated with the boat ramp.
- (ix) Access piers must be directly abutting the boat ramp and must not extend more than the channelward extent of the boat ramp or the minimum necessary to provide adequate access to the boat ramp, whichever is less.

a(6) Mooring Buoys:

This activity authorizes placement of mooring buoys (Section 10) (Navigable waters of the United States, including nontidal navigable waters of the United States, e.g., Potomac and Susquehanna Rivers, etc.).

(a) Category A Impact Limits and Requirements:

- (i) No application is required for Corps authorization. However, all mooring buoys must adhere to the MD DNR restrictions on where mooring buoys may be placed. See DNR's website at: https://dnr.maryland.gov/boating/Pages/srmbuoys.aspx.
- (ii) No mooring buoy(s) should be placed in areas mapped by the Virginia Institute of Marine Science to contain SAV within the previous five years of verified data.

(b) Category B Impact Limits and Requirements:

See Section III.B.2 for when an application is required to be submitted for Corps review.

(c) Requirements Applicable to Both Category A and Category B Activities:

- (i) Only non-commercial, single-boat mooring buoys are authorized by the activity. Commercial (I.e. buoy is intended to be used by multiple parties – such as at a marina or restaurant) mooring buoys are not authorized under this activity and are instead subject to alternative Corps permit review procedures.
- (ii) Water depths in the mooring areas shall be sufficient that moored vessels float at all stages of the tide. Boats should not hit bottom during low water conditions.
- (iii) The mooring buoy(s) and vessels attached thereto must not be placed in a marked navigation channel, or unmarked channel (area normally traversed by boats or areas of water commonly used for navigation) or within 150 feet of the horizontal limits of a Federal navigation channel, or block ingress to or egress from adjacent properties. An alternate Corps permit review procedure is required for moorings proposed to be located within Federal navigation channel horizontal setback limits. Mooring buoys are not authorized within Federal channel limits.

a(7) Structures in Fleeting and Anchorage Areas:

This activity authorizes structures, buoys, floats, and other devices placed within existing, authorized anchorage areas or fleeting areas to facilitate mooring vessels (Section 10) (Navigable waters of the United States, including nontidal navigable waters of the United States, e.g., Potomac and Susquehanna Rivers, etc.).

(a) Category A Impact Limits and Requirements:

No application is required for Corps authorization.

(b) Category B Impact Limits and Requirements:

See Section III.B.2 for when an application is required to be submitted for Corps review.

- (i) The anchorage or fleeting areas must be established for these purposes by the USCG.
- (ii) Anchorages or fleeting areas not established by the USCG require alternate Corps permit review procedures.

a(8) Temporary Recreational Structures:

This activity authorizes temporary recreational buoys, markers, small floating docks, and similar structures placed for seasonal recreational use or for recreational use during special events, such as water skiing competitions and boat races (Section 10) (Navigable waters of the United States, including nontidal navigable waters of the United States, e.g., Potomac and Susguehanna Rivers, etc.).

(a) Category A Impact Limits and Requirements:

- (i) The buoys, markers, and structures must be removed from the water within 30 days after the specific event or season has ended.
- (ii) The buoys, markers, and structures must be placed so that there is a buffer between them and any Federal navigation channel. The buffer must be at least 50 feet or a distance of three times the authorized depth of the Federal navigation channel, whichever is greater.
- (iii) At Corps reservoirs, the Operations Project Manager must approve each buoy or marker individually.
- (iv) Category B or alternate Corps permit review procedures (Section 10) are required for temporary recreational structures that will be emplaced for longer than 30 days after the use is discontinued.

(b) Category B Requirements:

If a project is not eligible for Category A, it must be reviewed under Category B or an alternate Corps permit review procedures, as appropriate.

(c) Requirements Applicable to Both Category A and Category B Activities:

- (i) Application must be submitted to MDE for Corps authorization.
- (ii) Temporary floating platforms at residential piers are not authorized under this activity.
- (iii) Temporary seasonal recreational structures, such as small floating docks, may be installed during the applicable season inclusive of any year. Authorization for Temporary seasonal structures under this MDSPGP-6 expires upon expiration of this MDSPGP-6. Permittees desiring to continue installing temporary seasonal structures beyond this expiration date must request a new permit.

a(9) Maintenance Dredging of Previously Authorized Dredged Areas in Tidal Waters:

This activity authorizes dredging below the mean high water mark and removal of accumulated sediment for the maintenance of existing marina basins, access channels to marinas or boat slips, and boat slips to previously authorized depths or controlling depths for ingress/egress, whichever is less. The maintenance dredging area must have been previously authorized by the Corps and the dredging completed in accordance with the terms and conditions of the Corps authorization (Sections 10 and 404; limited to all tidal waters).

(a) Category A Impact Limits and Requirements:

- (i) The proposed dredge area must not exceed 1/2 acre (21,780 square feet) and involve the removal of no more than 500 cubic yards of material.
- (ii) Category A only authorizes mechanical (Section 10) dredging. All hydraulic dredging (Section 10/404) must be reviewed under Category B or alternate Corps permit review procedures, as appropriate.
- (iii) Maintenance dredging is prohibited from April 1 through June 30 within all tidal waters of the Maryland coastal bays and their tidal tributaries to protect summer flounder nursery activities.
- (iv) Dredged material that is deposited in an upland site must be properly contained and stabilized to preclude any runoff into adjacent areas. The upland area must be properly designed to contain the material.
- (v) Category A does not authorize dredging within submerged aquatic vegetation beds or shellfish beds. These activities must be reviewed under Category B or alternative permit review.

(b) Category B Impact Limits and Requirements:

- (i) Mechanical and hydraulic dredging (Section 10/404) are authorized under Category B or alternate Corps permit review procedures, as appropriate.
- (ii) Clean dredged material may be disposed of at an approved upland disposal site or at an approved beneficial, re-use site, provided the Corps finds the dredged material to be suitable for such disposal. The discharge of dredged material for beneficial re-use must be specifically approved by the Corps under MDSPGP-6 Category B Activity f(2) Living Shorelines/Beach Nourishment or another Department of the Army authorization.

- (i) Application must be submitted to MDE for Corps authorization.
- (ii) Dredging must not be deeper than the water depths where the proposed dredge area will be connecting.
- (iii) Proper siltation controls must be used including, but not limited to, silt fencing and turbidity curtains.
- (iv) The proposed dredge area must not exceed the dredging depths and footprint as was previously authorized.
- (v) Dredged depths must not exceed the authorized depths at mean low water, including over dredging.
- (vi) Dredging activities should avoid disturbing shorelines colonized by vegetated wetlands to the extent practicable. The dredging activities should maintain a buffer distance between the toe/bottom of the final dredge slope (i.e., after the slope has stabilized under normal conditions) and vegetated wetlands that is equivalent to four times the final dredging depth (e.g., 20 linear feet for a five foot dredge depth) to prevent subsidence of these areas. This buffer should be depicted on project plans when dredging is proposed adjacent to vegetated wetlands.

- (vii) Authorization for maintenance dredging of the project under this MDSPGP-6 expires upon expiration of this MDSPGP-6. Permittees desiring to continue maintenance dredging beyond this expiration date must request a new permit.
- (viii) Applications for maintenance dredging must include a description of the type, composition (via grain size analysis), and quantity of the material to be dredged, the method of dredging, and the site and plans for disposal of the dredged material.

a(10) New Minor Dredging in Tidal Waters:

This activity authorizes new minor dredging below the mean high water mark (Sections 10 and 404; limited to all tidal waters).

(a) Category A Impact Limits and Requirements:

- (i) The total dredged area must not exceed 1,500 square feet.
- (ii) Total dredging volumes must not exceed 100 cubic yards of material.
- (iii) The landward edge of the dredge cut must be at least 15 feet channelward of the mean high water shoreline, unless the proposed dredge area is associated with a ramp, marine railway, or commercial travel lift.
- (iv) Existing depths within the proposed dredge area must exceed 3 feet below mean low water.
- (v) No dredging of or disposal into intertidal mudflats, wetlands, shellfish beds, and sites that support submerged aquatic vegetation (including sites where submerged aquatic vegetation is documented to exist within the last five years), or anadromous fish spawning areas is authorized (https://dnr.maryland.gov/ccs/coastalatlas/Pages/default.aspx provides areas of potential effect).
- (vi) New minor dredging is prohibited from April 1 through June 30 within all tidal waters of the Maryland coastal bays and their tidal tributaries to protect summer flounder nursery activities.
- (vii) Mechanical dredging only (Section 10) is authorized under Category A. Hydraulic dredging must be reviewed under Category B or alternate Corps permit review procedures, as appropriate
- (viii) All dredged material must be deposited in an upland site and must be properly contained and stabilized to preclude any runoff into adjacent areas. The upland area must be properly designed to contain the material.

(b) Category B Impact Limits and Requirements:

- (i) The dredged area must not exceed 1/2 acre (21,780 square feet).
- (ii) (Dredging volumes must not exceed 400 cubic yards of material.
- (iii) Hydraulic and mechanical dredging (Section 10/404) are authorized under Category B or alternate Corps permit review procedures, as appropriate.
- (iv) Dredged material may be disposed of at an approved upland disposal site or at an approved beneficial, re-use site, provided the Corps finds the dredged material to be

suitable for such disposal. The discharge of dredged material for beneficial re-use must be authorized under MDSPGP-6 Category B Activity f(2) *Living Shorelines/Beach Nourishment* or another Department of the Army authorization.

(c) Requirements Applicable to Both Category A and Category B Activities:

- (i) Application must be submitted to MDE for Corps authorization.
- (ii) Dredging must not be deeper than the water depths where the proposed dredge area will be connecting to.
- (iii) The dredging project must be a single and complete action and not affiliated with a proposal by local/county/state government to improve access throughout a tidal tributary.
- (iv) No dredging for the connection of canals or other artificial waterways to adjacent water bodies is authorized.
- (v) Dredged depths must not exceed the authorized depths at mean low water, including over dredging.

b) REPAIR AND MAINTENANCE ACTIVITIES:

The following activities must comply with all activity-specific impact limits and requirements, in addition to the general conditions of this permit. Maintenance activities generally do not require compensatory mitigation. For all losses of waters of the United States that require a Category B review associated with maintenance activities, the Corps may require compensatory mitigation, such as wetland restoration or stream restoration, to ensure that the activity results in minimal adverse effects on the aquatic environment.

b(1) General Maintenance:

This activity authorizes discharges of dredged or fill material for the repair, rehabilitation, or replacement of any currently serviceable structure or fill that was previously authorized or did not require a permit at the time it was constructed, provided that the structure or fill is not to be put to uses differing from those uses specified or contemplated for it in the original permit or the most recently authorized modification.. This activity authorizes minor deviations in the configuration of the structure or filled area, including changes in materials, construction techniques, current construction codes, or safety standards that are necessary to the repair, rehabilitation, or replacement, provided the adverse environmental effects resulting from such repair, rehabilitation, or replacement are minimal. Any stream channel modification is limited to the minimum necessary for the repair, rehabilitation, or replacement of the structure or fill; such modifications, including the removal of material from the stream channel, must be immediately adjacent to the project or within the boundaries of the structure or fill. Currently serviceable means that the structure or fill is usable in its current condition, or with some maintenance, but not so degraded as to essentially require reconstruction.

This activity also authorizes the removal of accumulated sediments and debris in the vicinity of, and within, existing structures (e.g., bridges, culverted road crossings, water intake structures, etc.). This activity does not apply to new stream restoration projects. This activity also authorizes repair, rehabilitation, or replacement in-kind of structures or fills destroyed or damaged by storms, floods, fire or other discrete events. This activity authorizes the repair, rehabilitation, or replacement of any previously authorized structure or fill that does not qualify for the Section 404(f) exemption for maintenance. This activity also authorizes temporary structures, work, and discharges of dredged or fill material necessary for associated construction activities or repairs, including but not limited to stream diversion devices, access fills, structures and/or fills for dewatering of construction sites, and placement of construction matting (Sections 10 and 404; all waters of the United States).

(a) Category A Impact Limits and Requirements:

- No application is required for Corps authorization. See Section III.B.2 for when an application is required to be submitted for Corps review.
- (ii) The total temporary (i.e., construction impacts including stream diversion devices, construction mats, etc.) and permanent impacts to waters of the United States, which includes tidal and nontidal wetlands, streams, rivers, navigable waters, and other open waters, are not to exceed one (1) acre (43,560 square feet) and/or 1,000 linear feet of streams, rivers, and other open waters. Of this overall one (1) acre impact limit, no more than 10,000 square feet of waters of the United States and/or 500 linear feet of stream may be permanent impacts.
- (iii) The removal of sediment is limited to the minimum necessary to restore the waterway in the immediate vicinity of the structure to the approximate dimensions that existed when the structure was built, but cannot extend any further than 200 linear feet in any direction from the structure.
- (iv) Impacts to submerged aquatic vegetation are not authorized under Category A.

(b) Category B Impact Limits and Requirements:

- (i) An application must be submitted to MDE for Corps authorization.
- (ii) Removal of sediments must not extend any further than 500 linear feet in any direction from the structure.

- (i) The application must include information regarding the original design capacities and configurations of the structures and fills (e.g., outfalls, intakes, impoundments, canals, culverts, etc.).
- (ii) The repair, rehabilitation, or replacement activity is limited to the original dimensions or configuration, except for minor deviations due to changes in materials, construction techniques, or current construction codes or safety standards. Minor deviations in the configuration of the structure or filled area must not exceed the minimum necessary to make the repair, rehabilitation, or replacement. New bank stabilization measures that were not included in the previously authorized structure or fill would require a separate authorization from the Corps.
- (iii) For proposed activities located within the Maryland coastal plain and piedmont waters in Harford and Cecil Counties, all in-water work must be avoided from February 15 to June 15 to protect anadromous fish migration and spawning activities. If compliance with this time-of-year restriction is not practicable, the Corps must review the activity under a Category B in coordination with NMFS-HCD.
- (iv) Repair, rehabilitation, or replacement of an existing serviceable structure should not result in the displacement of in-stream habitats or features important to anadromous, estuarine, and resident fish, such as plunge or scour pools. Work under this activity must not impede flow in the waterway and/or must not block or impede the movements of anadromous and resident fish.
- (v) The structure or fill must not be put to uses differing from those uses specified or contemplated for it in the original permit or the most recent authorized modification.

- (vi) Repair, rehabilitation, or replacement of previously authorized, currently serviceable structures or fills destroyed or damaged by storms, floods, fire, or other discrete events must be started or under contract to start within 2 years of the date that they were damaged or destroyed. In cases of catastrophic events, such as hurricanes or tornadoes, this two-year limit may be waived by the Corps, provided the permittee can demonstrate funding, contract, or other similar delays.
- (vii) Maintenance of existing stormwater management facilities must be performed in accordance with any maintenance plan to restore to the design as originally approved and constructed, which includes limiting excavation to the original contours.
- (viii) This activity does not authorize the discharge of dredged or fill material for the purpose of reclaiming land lost through gradual erosion processes.
- (ix) This activity does not authorize any maintenance dredging for the primary purpose of navigation, beach restoration, stream restoration, stream relocation, or stream channelization, and/or repair or replacement of bulkheads.
- (x) This activity does not authorize blasting or other forms of uncontained in-water demolition.
- (xi) All excavated materials must be deposited and retained in an upland (non-wetland) area.

b(2) Armoring Bridges, Causeways, and Culverts:

This activity authorizes discharges of dredged or fill material associated with armoring or strengthening of bridges, causeways, and culverts, including excavation to construct a toe for placement of armoring for the purpose of protecting any previously authorized, currently serviceable bridge, causeway, or culvert. Any bank stabilization measures not directly associated with the structure will require a separate Corps authorization. This activity also authorizes temporary structures, work, and discharges of dredged or fill material necessary for associated construction activities or repairs, including but not limited to stream diversion devices, access fills, structures and/or fills for dewatering of construction sites, and placement of construction matting (Sections 10 and 404; all waters of the United States).

(a) Category A Impact Limits and Requirements:

- (i) The total temporary and permanent impacts to all waters of the United States, which includes tidal and nontidal wetlands, streams, rivers, navigable waters, and other open waters, and are not to exceed 10,000 square feet and/or 500 linear feet of streams, rivers, and other open waters.
- (ii) Discharges must not extend any further than 200 linear feet in any direction from the structure.

(b) Category B Impact Limits and Requirements:

- (i) The single and complete project will result in no more than a total ½ acre loss of tidal and nontidal waters of the United States, to include stream channel, wetlands, and open waters and the loss of stream channel may not exceed 1,000 linear feet.
- (ii) Armoring must not extend any further than 500 linear feet in any direction from the structure.
- (c) Requirements Applicable to Both Category A and Category B Activities:

- (i) Application must be submitted to MDE for Corps authorization.
- (ii) The armoring must be the minimum necessary to protect the structure or to ensure the safety of the structure.
- (iii) This activity does not authorize stream channelization or stream relocation projects.
- (iv) This activity does not authorize the construction of any dams or dikes.
- (v) Material used (in order of preference) must be clean stone, broken concrete, or
- (vi) Material used (in order of preference) must be clean stone, broken concrete, grout bags. If broken concrete is used for armoring, it must be clean and free of rebar or other protruding reinforcement.
- (vii) This activity does not authorize dredging.
- (viii) The armoring material must not extend into a marked, lighted, charted, or Federal navigation channel.
- (ix) The activity is limited to the minimum necessary to protect the structure or to ensure the safety of the structure.
- (x) The following conditions are applicable to Coastal Plain Streams (tidal and nontidal) in Maryland, and Piedmont streams in Cecil and Harford Counties:
 - (1) Armoring and/or scour protection for bridges, arches, and culverts shall provide a low flow channel that will pass anadromous fish during the spring migratory season (February 15 June 15). The low flow channels shall provide a flow depth not less than 12 inches, and never less than 8 inches during the spring migratory period. For armoring culverts of diameter equal to or less than 36 inches, flow depth in the low flow channel shall be comparable to depths in adjacent, undisturbed reaches of stream. Flow velocities in the low flow channel should also be comparable to flows in adjacent, undisturbed reaches of stream, as experienced during the spring migratory season. For projects where on-site conditions (e.g., design of the existing culvert or other crossing structure) limit the ability to construct a low flow channel with the latter specifications, the applicant shall submit a narrative, along with their application, documenting site conditions and limitations that prohibit compliance with these low flow channel specifications.
 - (2) Armoring and/or scour protection for bridges, arches, and culverts that cannot be constructed with low flow channels in accordance with the requirements in (1) above, are not eligible for Category A and must be reviewed under Category B or alternate Corps permit review procedures, as appropriate.
 - (3) For proposed activities located within the Maryland coastal plain and piedmont waters in Harford and Cecil Counties, all in-water work must be avoided from February 15 to June 15 to protect anadromous fish migration and spawning activities. If compliance with this time-of-year restriction is not practicable, the Corps must review the activity under a Category B in coordination with NMFS-HCD.

b(3) Bulkhead Repair or Replacement, including Stone Toe Protection:

This activity authorizes discharges of dredged or fill material associated with repair or replacement of deteriorating or damaged bulkheads or other forms of vertical walls which are still functional. This activity also authorizes the placement of riprap along the base of a replacement or existing bulkhead or other forms of vertical walls for the purpose of toe protection (Sections 10 and 404; all waters of the United States).

(a) Category A Impact Limits and Requirements:

- (i) No application is required for Corps authorization.
- (ii) The bulkhead repair or replacement, when using wood or corrugated sheeting, must not extend more than 18 inches channelward of the existing structure as measured from the channelward edge of the existing bulkhead piling to the inner-most face of the proposed bulkhead sheeting.
- (iii) Discharges associated with the repair or replacement of a bulkhead must not exceed an average of 1 cubic yard per running foot placed along the bank below the plane of the mean high water mark.
- (iv) Stone toe protection placed along the base of a replacement or existing bulkhead must not extend more than 10 feet channelward of the bulkhead.
- (v) No discharge of dredged or fill material may be placed into vegetated wetlands or submerged aquatic vegetation.

(b) Category B Impact Limits and Requirements:

- (i) Application must be submitted to MDE for Corps authorization.
- (ii) The bulkhead repair or replacement, when using wood or corrugated sheeting must not extend more than 3 feet channelward of the existing structure, as measured from the channelward edge of the existing bulkhead piling to the inner-most face of the proposed bulkhead sheeting.
- (iii) Stone toe protection placed along the base of a replacement or existing bulkhead mmust not extend more than 10 feet channelward of the bulkhead or the minimum necessary to provide adequate stabilization.
- (iv) Impacts to waters of the United States are not to exceed 10,000 square feet.
- (v) The total amount of vegetated wetlands which may be filled, in square feet, must not exceed the length of the bulkhead repair along the shoreline in linear feet (e.g., 100 square feet maximum for a 100-foot-long bulkhead).
- (vi) This activity does not authorize the filling of wetlands behind free-standing bulkheads that have never been backfilled.

- (i) No material may be placed in excess of the minimum needed for erosion protection.
- (ii) The linear length of the replacement bulkhead/wall may not extend along the shoreline beyond the ends of the existing bulkhead/wall.

- (iii) The existing bulkhead/wall must be functional.
- (iv) Any stone used for toe protection must be clean and free of toxins.

b(4) Maintenance of Tidal Roadside Ditches:

This activity authorizes maintenance sediment and debris removal of tidally influenced roadside drainage ditches and their outlets. This activity also authorizes temporary structures, work, and discharges of dredged or fill material into tidal waters of the United States necessary for associated construction activities or repairs, including but not limited to stream diversion devices, access fills, structures and/or fills for dewatering of construction sites, and placement of construction matting (Section 10 and 404; limited to all tidal wetlands and waters).

(a) Category A Impact Limits and Requirements:

- (i) No application is required for Corps authorization.
- (ii) The total temporary and permanent impacts to tidal ditches and tidal wetlands are not to exceed 10,000 square feet and/or 500 linear feet of drainage ditch being maintained.

(b) Category B Impact Limits and Requirements:

- (i) Application must be submitted to MDE for Corps authorization.
- (ii) This activity authorizes maintenance activities of tidal roadside ditches that exceed design criteria of Category A and meet the Category B conditions and General Conditions herein.

- (i) This activity authorizes work only in roadside ditches and their outlets that are subject to the ebb and flow of the tide.
- (ii) For proposed activities located within the Maryland coastal plain and piedmont waters in Harford and Cecil Counties, all in-water work must be avoided from February 15 to June 15 to protect anadromous fish migration and spawning activities. If compliance with this time-of-year restriction is not practicable, the Corps must review the activity under a Category B in coordination with NMFS-HCD.
- (iii) This activity does not authorize stationing equipment in the ditch. Work should be done from the bank or road crossing using the appropriate equipment, such as an excavator arm or boom.
- (iv) The maintenance must not enlarge or change the length, width, depth, or shape of the ditch from its original design dimensions and configurations. Maintenance cannot increase drainage capacity beyond the original as-built capacity nor can it expand the area drained by the ditch as originally constructed (i.e., the capacity of the tidal roadside ditch must be the same as originally constructed and it cannot drain additional wetlands or other waters of the United States).
- (v) The location of the centerline of the tidal roadside ditch must be approximately the same as the location of the centerline of the original design.
- (vi) This activity does not authorize stream channelization or stream relocation projects.

- (vii) Excavated material must be placed in an upland disposal site, must be properly contained and stabilized, and placed where the material: (1) will not wash back into the ditch and/or adjacent tidal waters; (2) will not wash into and/or fill adjacent wetlands; (3) will not adversely impact the function of the natural floodplain; and (4) will not create a restriction or impediment to the movement of aquatic species indigenous to the water, or to the passage of normal or expected high flows and tidal exchanges. Excavated material may be placed on existing upland ditch banks/berms.
- (viii) Placement of the excavated materials in waters of the United States, including wetlands, is not authorized by this activity.

b(5) Maintenance of Tidal Roadside Ditches:

This activity authorizes the maintenance sediment and debris removal of existing mosquito control tidal ditches and tidal ponds and their radial ditches. This activity also authorizes temporary structures, work, and discharges of dredged or fill material into tidal wetlands and waters of the United States necessary for associated construction activities or repairs, including but not limited to stream diversion devices, access fills, structures and/or fills for dewatering of construction sites, and placement of construction matting. The acreage and linear feet of impact to tidal ditches and tidal wetlands includes the excavated area, plus areas filled above wetland elevations with sidecasting. This activity authorizes work only in mosquito control tidal ditches, tidal ponds, and their radial ditches that are subject to the ebb and flow of the tide. (Section 10 and Section 404 for placement on marsh, in accordance with the activity-specific requirements; limited to all tidal ditches and wetlands).

(a) Category A Impact Limits and Requirements:

- (i) No application is required for Corps authorization.
- (ii) The total temporary and permanent impacts to tidal ditches and tidal wetlands are not to exceed 10,000 square feet and/or 500 linear feet of ditch being maintained.

(b) Category B Impact Limits and Requirements:

- (i) Application must be submitted to MDE for Corps authorization.
- (ii) The single and complete project will result in no more than a total ½ acre loss of tidal waters of the United States, to include stream channel, wetlands, and open waters and the loss of stream channel may not exceed 1,000 linear feet.

- (i) For proposed activities located within the Maryland coastal plain and piedmont waters in Harford and Cecil Counties, all in-water work must be avoided from February 15 to June 15 to protect anadromous fish migration and spawning activities. If compliance with this time-of-year restriction is not practicable, the Corps must review the activity under Category B in coordination with NMFS-HCD.
- (ii) Suitable equipment that is not stationed in the ditch, preferably a rotary ditcher, will be used for the clean-out activities. When a rotary ditcher is not available or cannot be used, other equipment types are acceptable provided that material taken from the ditches is graded to as near wetland level as possible. Material dug with crane or backhoe should be placed on alternate sides of the ditch so as not to form a continuous line of excavated material, which would impede water movement across the wetland surface.

- (iii) The excavated material must be placed in a manner to minimize disturbance to adjacent wetlands. Placement methods include spreading the material thinly on the wetland surface and grading the material as low as possible without undue disturbance to the nearby vegetated wetland, or placing the material in unvegetated mosquito-breeding low pockets.
- (iv) The maintenance must not enlarge or change the length, width, depth, and shape of the ditch from its original design dimensions and configurations. Maintenance cannot expand the area drained by the ditch beyond original design.
- (v) The excavated material must be placed in locations where the material does not: (1) wash back into the ditch; (2) restrict or impede the movement of aquatic species indigenous to waters or the passage of normal or expected high flows; or (3) adversely impact the functions of the natural floodplain.

b(6) Culvert Pipe Grouting/Sealing and Joint Repairs:

This activity authorizes the discharge of grout paving material associated with repairs to degraded pipe and box culverts into waters of the United States. This activity also authorizes temporary structures, work, and discharges of dredged or fill material necessary for associated construction activities or repairs, including but not limited to stream diversion devices, access fills, structures and/or fills for dewatering of construction sites, and placement of construction matting in waters of the U.S. (Sections 10 and 404, all waters of the United States).

(a) Category A Impact Limits and Requirements:

- (i) The total temporary and permanent impacts to nontidal waters of the United States are limited to the minimum necessary to repair the structure or to ensure the safety of the structure and are not to exceed 10,000 square feet of nontidal waters of the U.S. and/or 1,000 linear feet of nontidal streams, rivers, or other open waters.
- (ii) Category A does not authorize impacts to tidal streams or tidal wetlands. These activities must be reviewed under Category B or alternate Corps permit review procedures, as appropriate.

(b) Category B Impact Limits and Requirements:

(i) The single and complete project will result in no more than a total ½ acre loss of tidal and nontidal waters of the United States, to include stream channel, wetlands, and open waters and the loss of stream channel may not exceed 1,000 linear feet.

- (i) Application must be submitted to MDE for Corps authorization.
- (ii) For proposed activities located within the Maryland coastal plain and piedmont waters in Harford and Cecil Counties, all in-water work must be avoided from February 15 to June 15 to protect anadromous fish migration and spawning activities. If compliance with this time-of-year restriction is not practicable, the Corps must review the activity under a Category B in coordination with NMFS-HCD.
- (iii) The total temporary (i.e., construction impacts, including stream diversion devices, etc.) and permanent impacts to waters of the United States is limited to the minimum necessary to repair the structure or to ensure the safety of the structure.
- (iv) All work must be conducted in dry conditions using an appropriate stream diversion

technique.

- (v) Base flow must be maintained in all intermittent and perennial streams.
- (vi) The activity must not impound the stream or river.
- (vii) This activity does not authorize installation of new culverts or work on existing bottomless arch culverts and bridge spans.
- (viii) To avoid in-stream pH changes (i.e., pH spikes) onsite and downstream, grout/concrete must be cured prior contact with the stream.

c) Underground and Overhead Utility Line Activities:

The following activities must comply with all activity-specific impact limits and requirements, in addition to the general conditions of this permit. This activity authorizes activities required for the construction, maintenance, repair, and removal of utility lines and associated facilities, including the associated excavation, backfill, or bedding for the utility lines in waters of the United States, provided there is no change in pre-construction contours. This activity also authorizes mechanized land clearing; construction of temporary and permanent access roads for construction and maintenance of the utility line; and construction of foundations for overhead utility towers, poles, and anchors in waters of the United States.

c(1) Utility Lines:

This activity authorizes the construction, maintenance, or repair of utility lines, including outfall and intake structures, and the associated mechanized land clearing, excavation, backfill, or bedding for the utility lines, in all waters of the United States, provided there is no change in pre-construction contours. A utility line is defined as any pipe or pipeline for the transportation of any gaseous, liquid, liquefiable, or slurry substance. Utility lines also include any cable, line, or wire for the transmission of electricity, telephone and telegraph messages, radio, television, or other communication. The term "utility line" does not include activities which drain a water of the United States, such as drainage tile, or French drains. Individual impacts for a utility project will be added cumulatively for review of the overall project. Pipes or pipelines used to transport gaseous, liquid (i.e. water, etc.), liquescent, or slurry substances (i.e. sewage, etc.) over navigable waters of the United States are considered to be bridges, not utility lines, and may require a permit from the U.S. Coast Guard pursuant to Section 9 of the Rivers and Harbors Act of 1899. However, any discharges of dredged or fill material into waters of the United States associated with such pipelines will require a Section 404 permit. (Sections 10 and 404; all waters of the United States).

(a) Category A Impact Limits and Requirements:

- (i) The total temporary and permanent impacts to nontidal waters of the United States, which includes nontidal wetlands, streams, rivers, and other open waters, are not to exceed 10,000 square feet and/or 200 linear feet of streams, rivers, and other nontidal open waters. The permanent impacts to WOTUS must only include conversion of non-tidal wetland type.
- (ii) This Category A activity does not authorize work in, over, or under navigable waters under Section 10 of the Rivers and Harbors Act of 1899, (e.g., Potomac River, Susquehanna River, Chesapeake Bay, all tidal tributaries, etc.) or tidal wetlands. All utility line activities, including access roads, constructed or installed in, over, or under navigable waters of the United States, including navigable nontidal Section 10 waters of the United States, and all tidal wetlands, require review under Category B or alternate Corps permit review procedures, as appropriate.
- (iii) Limit-of-disturbance for the construction of utility lines within nontidal waters of the United States, including wetlands, must be limited to the minimum width necessary

- and not to exceed 30 feet in width.
- (iv) The utility line must make a perpendicular crossing of any stream channel, except for instances where the existing on site conditions would require a diagonal crossing of the waterway.
- (v) Open-cut pipeline installation within wetlands adjacent to a stream must not parallel a stream channel for more than 100 feet along the ordinary high water mark.
- (vi) The top of the cable, encasement, or pipeline shall be located a minimum of 3 feet below the existing bottom elevation of the streambed and generally does not require any riprap protection in-stream. When the utility is placed in bedrock, a minimum depth of 1 foot from the lowest point in the natural contour of the streambed shall be maintained.

(b) Category B Impact Limits and Requirements:

- (i) This activity does not authorize any losses of WOTUS.
- (ii) Where the proposed utility line is constructed or installed in, under, or over navigable waters of the United States (i.e., Section 10 waters), copies of the application and permit verification will be sent by the Corps to the National Oceanic and Atmospheric Administration (NOAA), National Ocean Service (NOS), for charting the utility line to protect navigation.
- (iii) For all submerged utility lines crossing navigable waters of the United States, the cross-sectional view drawing submitted with the application shall show the utility line crossing from bank to bank in relationship to the waterway bottom. In addition, the location and depth of any Federal navigation channel shall be shown in relation to the proposed utility line.
- (iv) As built drawings: Within 60 days of completing an activity that involves an aerial transmission line, submerged cable, or submerged pipeline crossing a navigable water of the United States (Section 10 waters), the permittee must furnish the Corps and the National Oceanic and Atmospheric Administration, Nautical Data Branch, N/CS26, Station 7317, 1315 East-West Highway, Silver Spring, Maryland 20910 with professional, certified as-built drawings, to scale, with control (i.e., latitude/longitude, state plan coordinates), depicting the alignment and minimum clearance of the aerial wires above the mean high water line at the time of the survey or depicting the elevations and alignment of the buried cable or pipeline crossing the navigable waterway (Section 10 waters).

- (i) Application must be submitted to MDE for Corps authorization.
- (ii) Directional drilling, jack and bore, missile, or similar methods are the preferred method of installation.
- (iii) Clearing of wetlands and fragmentation of large tracts of forested wetlands shall be minimized by routing utility lines outside wetlands and forested tracts or on the edges of wetlands and forested tracts where possible.
- (iv) When underground utility lines are installed in streams and wetlands, the trench

cannot be constructed or backfilled in such a manner as to drain waters of the United States (e.g., backfilling with extensive gravel layers, creating a French drain effect). Clay plugs, impervious membranes, or other materials may be placed in the trenches to ensure that the trench does not drain the waters of the United States through which the utility line is installed.

- (v) For energy production and transmission projects involving tall structures such as wind turbines, solar power towers, overhead electrical transmission utility and power lines and other energy systems including geothermal and solar panels coordination with the DoD Military siting clearing house. Prior to the approval of the application, permittees must submit the Informal Review Response Letter from the DoD military siting clearinghouse ((32 CFR 211.8) https://www.acq.osd.mil/dodsc/contact/dodreview-process.html) to the reviewing agencies.
- (vi) In wetlands, the top 6 to 12 inches of the trench must be backfilled with the top 6 to 12 inches of topsoil removed from the trench.
- (vii) Exposed slopes and stream banks must be stabilized and revegetated, preferably with native, woody species, immediately after construction of the authorized activity is completed.
- (viii) When mechanized landclearing results in the permanent removal or conversion of a forested or scrub-shrub wetland to an herbaceous wetland in the permanently maintained utility right-of-way, compensatory mitigation is required to offset the adverse effects of the project. This is in addition to the requirement to mitigate for other permanent wetland and nontidal stream impacts resulting from the discharge of dredged or fill material.
- (ix) This activity does not authorize utility substations. Utility substations must be reviewed under Section IV.B.1.e.(1), Minor Nontidal Fills or alternate Corps permit review procedures, as appropriate.
- (x) For directional drilling activities authorized by this MDSPGP-6 activity, a remediation plan for the inadvertent returns of drilling muds must be provided with the application for review and approval. The remediation plan must include a detailed narrative of methods to contain and remediate impacts associated with inadvertent returns of drilling muds, information on equipment kept on site to handle inadvertent returns, and coordination procedures with the Corps and MDE in the event of inadvertent returns of drilling muds.

c(2) Foundations for Overhead Utility Line Towers, Poles, and Anchors:

This activity authorizes mechanized land clearing, the construction or maintenance of foundations for overhead utility line towers, poles, and anchors in waters of the United States, provided the foundations are the minimum size necessary and separate footings for each tower leg (rather than a larger single pad) are used where feasible. Individual impacts for a utility project will be added cumulatively for review of the overall project.

(a) Category A Impact Limits and Requirements:

- (i) The total temporary and permanent impacts to nontidal waters of the United States, which includes nontidal wetlands, streams, rivers, and other open waters, are not to exceed 10,000 square feet and/or 200 linear feet of streams, rivers, and other nontidal open waters.
- (ii) This Category A activity does not authorize work in, over, or under navigable waters

under Section 10 of the Rivers and Harbors Act of 1899, (e.g., Potomac River, Susquehanna River, Chesapeake Bay, all tidal tributaries, etc.) or tidal wetlands. All utility line activities, including access roads constructed or installed in, over, or under navigable waters of the U.S., including navigable nontidal Section 10 waters of the United States, and all tidal wetlands, require review under Category B or alternate Corps permit review procedures, as appropriate.

(iii) Overhead utility line towers, poles, and anchors must not be located within channels of nontidal streams (below the ordinary high water line) to avoid adverse effects on the morphometry of the stream channel.

(b) Category B Impact Limits and Requirements:

- (i) The single and complete project will result in no more than a total ½ acre loss to tidal and nontidal waters of the United States, to include stream channel, wetlands, and open waters and the loss of stream channel may not exceed 1,000 linear feet.
- (ii) Where the proposed work is constructed or installed in, over or under navigable waters of the United States, copies of the application and permit verification will be sent by the Corps to the NOAA, NOS, for charting the utility line to protect navigation.
- (iii) For aerial electric power transmission lines crossing navigable waters of the United States, the minimum clearances listed under General Conditions (VII.A.10.) must be followed.

(c) Requirements Applicable to Both Category A and Category B Activities:

- (i) Application must be submitted to MDE for Corps authorization.
- (ii) Clearing of wetlands and fragmentation of large tracts of forested wetlands shall be minimized by routing the utility project outside wetlands and forested tracts or on the edges of wetlands and forested tracts where possible.
- (iii) For energy production and transmission projects involving tall structures such as wind turbines, solar power towers, overhead electrical transmission utility and power lines and other energy systems including geothermal and solar panels coordination with the DoD Military siting clearing house. Prior to the approval of the application, permittees must submit the Informal Review Response Letter from the DoD military siting clearinghouse (h https://www.acq.osd.mil/dodsc/contact/dod-reviewprocess.html) to the reviewing agencies.
- (iv) Exposed slopes and stream banks must be stabilized and revegetated, preferably with native, woody species, immediately after construction of the utility line is completed.
- (v) This activity does not authorize utility substations. Utility substations must be reviewed under Section IV.B.1.e(1), Minor Nontidal Fills, or alternate Corps permit review procedures, as appropriate.

c(3) Utility Access Roads:

This activity authorizes the mechanized land clearing and construction of access roads for the construction and maintenance of utility lines, including overhead power lines. Individual impacts for a utility project will be added cumulatively for review of the overall project.

(a) Category A Impact Limits and Requirements:

- (i) The total temporary and permanent impacts to nontidal waters of the United States due to construction of all access roads associated with construction of the utility line are not to exceed 5,000 square feet and/or 200 linear feet of nontidal streams, rivers, and other nontidal open waters.
- (ii) This Category A activity does not authorize work in, over, or under navigable waters under Section 10 of the Rivers and Harbors Act of 1899, (e.g., Potomac River, Susquehanna River, Chesapeake Bay, all tidal tributaries, etc.), tidal wetlands, or nontidal wetlands adjacent to tidal waters. All utility line activities, including access roads constructed or installed in, over, or under navigable waters of the United States, tidal waters, or in nontidal wetlands adjacent to tidal waters, require review Category B or alternate Corps permit review procedures, as appropriate.
- (iii) Limit-of-disturbance for the construction of utility lines within nontidal waters of the United States, including wetlands, must be limited to the minimum width necessary and not to exceed 30 feet in width.

(b) Category B Impact Limits and Requirements:

- (i) The single and complete project will result in no more than a total ½ acre loss to tidal and nontidal waters of the United States, to include stream channel, wetlands, and open waters and the loss of stream channel may not exceed 1,000 linear feet.
- (ii) Where the proposed access road is constructed or installed in or over navigable waters of the United States (i.e., Section 10 waters), copies of the application and permit verification will be sent by the Corps, when appropriate, to the NOAA, NOS, for charting the access road to protect navigation.

- (i) Application must be submitted to MDE for Corps authorization.
- (ii) Clearing of wetlands and fragmentation of large tracts of forested wetlands shall be minimized by routing utility lines and access roads outside wetlands and forested tracts or on the edges of wetlands and forested tracts, where possible.
- (iii) Exposed slopes and stream banks must be stabilized and revegetated, with native, woody species, immediately after construction of the utility line is completed.
- (iv) All temporary and permanent road crossings must be the minimum width necessary for the crossing. Access roads must be constructed as near as possible to preconstruction contours and elevations (e.g., at grade contour roads or geotextile/gravel roads). Access roads constructed above pre-construction contours and elevations in waters of the United States must be properly bridged or culverted to maintain surface flows.
- (v) When mechanized landclearing results in the permanent removal or conversion of a forested or scrub-shrub wetland to an herbaceous wetland in the permanently maintained utility right-of-way, compensatory mitigation is required to offset the adverse effects of the project. This is in addition to the requirement to mitigate for permanent wetland impacts resulting from the discharge of dredged or fill material.

(vi) This activity does not authorize utility substations. Utility substations must be reviewed under Section IV.A.1.e(1), Minor Nontidal Fills, or alternate Corps permit review procedures, as appropriate.

d) LINEAR TRANSPORTATION ACTIVITIES:

All work authorized by this activity, including discharges, must comply with all activity-specific impact limits and requirements, in addition to the general conditions of this permit. This activity authorizes discharges of dredged or fill material associated with new construction, expansion, modification, or improvement of temporary and permanent linear transportation projects (e.g., roads, highways, railways, trails, airport runways, driveways, and taxiways), which cross waters of the United States, including streams and wetlands. This activity cannot be used to authorize non-linear features commonly associated with transportation projects, such as vehicle maintenance or storage buildings, parking lots, train stations, or aircraft hangers. (Sections 10 and 404; all waters of the United States). Note: Some discharges for the construction of farm roads or forest roads, or temporary roads for moving mining equipment may qualify for an exemption under Section 404(f) of the Clean Water Act (see 33 CFR 323.4).

New crossings of all waters of the United States will be reviewed based on the following order of preference: (a) bridge, (b) bottomless arch culvert, and (c) pipe or box culvert. Written documentation is required to support the preferred crossing method.

(a) Category A Impact Limits and Requirements:

- (i) The total temporary and permanent impacts to nontidal waters of the United States, which includes nontidal wetlands, streams, rivers, and other open waters, are not to exceed 5,000 square feet and/or 200 linear feet of streams, rivers, and other nontidal open waters.
- (ii) This activity can authorize multiple road crossings provided that the total temporary and permanent impact of all of the crossings meets the 5,000 square feet and 200 linear feet impact limit.
- (iii) This Category A activity does not authorize work in navigable waters under Section 10 of the Rivers and Harbors Act of 1899, (e.g., Potomac River, Susquehanna River, Chesapeake Bay, all tidal tributaries, etc.), tidal wetlands, or in nontidal wetlands adjacent to tidal waters. Category B or alternate Corps permit review procedure is required.
- (iv) Category B or alternate Corps permit review procedures are required for stream relocation projects that do not propose nature-based techniques such as bioengineering and vegetative stabilization to relocate impacted streams.

(b) Category B Impact Limits and Requirements:

- (i) The single and complete project will result in no more than ½ acre of loss of tidal and nontidal waters of the United States, to include stream channel, wetlands, and open waters and the loss of stream channel may not exceed 1,000 linear feet.
- (ii) (Where the proposed work is constructed or installed in navigable waters of the United States, copies of the application and MDSPGP-6 verification will be sent by the Corps to the NOAA, NOS, for charting the crossing to protect navigation.

- (i) Application must be submitted to MDE for Corps authorization.
- (ii) The width of the fill must be limited to the minimum necessary for the crossing.

- (iii) The crossing must not be used as a berm for a permanent impoundment.
- (iv) Exposed slopes and stream banks must be stabilized and revegetated, with native, woody species, immediately after construction of the road crossing is completed.
- Stream relocation using nature-based techniques is generally considered to be selfmitigating.
- (vi) If not using the preferred crossing options such as use of a bridge or bottomless arch, the applicant must provide a narrative with their joint permit application that documents the measures evaluated to minimize impacts to waters of the U.S., as well as specific documentation concerning site conditions and limitations on utilizing the preferred options including cost, and engineering factors and site specific limiting factors. This documentation must also include photographs documenting site conditions.

e) FILL ACTIVITIES:

The following activities must comply with all activity-specific impact limits and requirements, in addition to the general conditions of this permit.

e(1) Minor Nontidal Fills:

This activity authorizes discharges of dredged or fill material in nontidal wetlands and nontidal streams. (Sections 10 and 404; limited to nontidal wetlands and streams, including navigable nontidal Section 10 waters, e.g., Potomac and Susquehanna Rivers, etc.)

(a) Category A Impact Limits and Requirements:

The total temporary and permanent impacts to waters of the United States, which includes nontidal wetlands, streams, rivers, and other nontidal open waters, are not to exceed 5,000 square feet and/or 200 linear feet of streams, rivers, and other nontidal open waters.

(b) Category B Impact Limits and Requirements:

The single and complete project will result in no more than a total $\frac{1}{2}$ acre loss to nontidal waters of the United States, to include stream channel, wetlands, and open waters and the loss of stream channel may not exceed 1,000 linear feet.

- (i) Application must be submitted to MDE for Corps authorization.
- (ii) This activity authorizes work only in nontidal wetlands, streams, rivers, and other nontidal open waters.
- (iii) This activity does not authorize types of work for which there are other, more specific Category A/B activities, such as Linear Transportation Activities, Utility Lines, etc.
- (iv) This activity does not authorize stream restoration projects. This activity does not authorize construction associated with mitigation banks or in-lieu fee mitigation projects. This activity does not authorize discharges for stream diversions.
- (v) This activity does not authorize the discharge of fill into streams for the construction of berms for in-line (i.e., in-stream) stormwater management facilities, permanent

dikes, weirs, dams, water withdrawals, or water diversions. This activity also does not authorize the construction of any kind of pond that would impound water into a stream or wetland. It does authorize impacts for the purpose of enhancing farmed wetlands located in agriculture fields or restoring or enhancing hydrology to a prior-converted wetland.

(vi) For energy production and transmission projects involving tall structures such as wind turbines, solar power towers, overhead electrical transmission utility and power lines and other energy systems including geothermal and solar panels coordination with the DoD Military siting clearing house. Prior to the approval of the application, permittees must submit the Informal Review Response Letter from the DoD military siting clearinghouse (h https://www.acq.osd.mil/dodsc/contact/dod-reviewprocess.html) to the reviewing agencies.

e(2) Agricultural Activities:

This activity authorizes discharges of dredged or fill material into nontidal waters of the United States for the purpose of improving agricultural production, including construction of building pads for farm buildings, and construction of tide gates designed to prevent the encroachment of salt water into agricultural drainage ditches. Authorized activities include the installation, placement, or construction of drainage tiles, ditches, or levees; mechanized land-clearing; land leveling; the relocation of existing serviceable drainage ditches constructed in waters of the United States; and similar activities. This activity does not authorize construction of farm ponds or aquaculture ponds in nontidal streams (Section 404; nontidal waters only). Note: Some discharges for agricultural activities may qualify for an exemption under Section 404(f) of the Clean Water Act (see 33 CFR 323.4). This activity may authorize those regulated agricultural activities that do not qualify for the Clean Water Act Section 404(f)(1) exemptions because of the recapture provision at Section 404(f)(2).

(a) Category A Impact Limits and Requirements:

- (i) The total temporary and permanent impacts to nontidal waters of the United States, which includes wetlands, streams, and other open waters, are not to exceed 10,000 square feet and/or 200 linear feet of streams, rivers, and other nontidal open waters.
- (ii) This activity does not authorize discharges into nontidal wetlands adjacent to tidal waters. Such projects must be reviewed under Category B or alternate Corps permit review procedures, as appropriate.

(b) Category B Impact Limits and Requirements:

- (i) The single and complete project will result in no more than a total ½ acre loss to nontidal waters of the United States, to include stream channel, wetlands, and open waters and the loss of stream channel may not exceed 1,000 linear feet.
- (ii) This activity does not authorize the relocation of greater than 300 linear feet of existing serviceable drainage ditches constructed in nontidal streams.

- (i) Application must be submitted to MDE for Corps authorization.
- (ii) For discharges into waters of the United States to improve agricultural production, if the permittee is a United States Department of Agriculture (USDA) program participant, they must: (a) obtain a categorical minimal effects exemption, minimal effect exemption, or mitigation exemption from Natural Resources Conservation Service (NRCS) in accordance with the provisions of the Food Security Act of 1985,

- as amended, (b) have a NRCS-certified wetland delineation, and (c) implement an NRCS-approved compensatory mitigation plan that fully offsets losses of waters of the United States, if required.
- (iii) For discharges into waters of the United States to improve agricultural production, if the permittee is not a USDA program participant, a compensatory mitigation proposal must be included to offset losses of waters of the United States.
- (iv) This activity does not authorize any work in perennial streams.
- (v) This activity does not regulate discharges associated with agricultural activities when the discharge qualifies for an exemption under Section 404(f) of the CWA, as described in DA regulations at 33 CFR 323.4.
- (vi) For the construction of building pads for farm buildings, only wetlands that were in agricultural production prior to December 23, 1985, (i.e., farmed wetlands) may be impacted.
- (vij) Tide gates must be placed as close as possible to the affected agricultural field.
- e(3) Soil Investigations, Scientific Measurement Devices, and Survey Activities:

This activity authorizes discharges of dredged or fill material for soil investigations and survey activities. Authorized survey activities include core sampling, seismic exploratory operations, plugging of seismic shot holes and other exploratory-type bore holes, exploratory trenching, soil survey and sampling, sample plots or transects for wetland delineations, percolation tests for sewage disposal fields, survey markers or survey monuments, piezometers and groundwater monitoring devices, and historic resources surveys. For purposes of this activity, the term "exploratory trenching" means mechanical land clearing of the upper soil profile to expose bedrock or substrate for the purpose of mapping or sampling the exposed material. In addition, this activity authorizes discharges of dredged or fill material associated with devices whose purpose is to measure and record scientific data, such as staff gauges, tide and current gauges, meteorological stations, water recording and biological observation devices, water quality testing and improvement devices, and similar structures. This activity does not authorize any permanent structures or the drilling and the discharge of excavated material from test wells for oil and gas exploration. Fill placed for roads and other similar activities is not authorized by this activity. Temporary road crossings shall be reviewed under Section IV.B.1.e(7), Temporary Construction Access, Stream Diversion, and Dewatering. The discharge of drilling mud and cuttings may require a permit under Section 402 of the CWA (Sections 10 and 404; all waters of the United States).

(a) Category A Impact Limits and Requirements:

- (i) No application is required for Corps authorization.
- (ii) The total temporary and permanent impact to waters of the United States, which includes tidal and nontidal wetlands, streams, rivers, navigable waters, and other open waters, is not to exceed 10,000 square feet and/or 200 linear feet of streams, rivers, and other open waters.
- (iii) Small weirs and flumes constructed to record water quantity and velocity are also authorized provided the discharge is limited to 10 cubic yards.
- (iv) This Category A activity does not authorize seismic activities. These projects must be reviewed under Category B or alternate Corps permit review procedures, as appropriate.
- (v) This Category A activity authorizes discharges and structures associated with

archaeological surveys, within the Category A impact threshold, but does not authorize discharges and structures associated with the recovery of historic resources. Regulated activities associated with the recovery of historic resources must be reviewed under Category B or alternate Corps permit review procedures, as appropriate.

(b) Category B Impact Limits and Requirements:

- (i) Application must be submitted to MDE for Corps authorization.
- (ii) The single and complete project will result in no more than a total ½ acre loss to tidal and nontidal waters of the United States, to include stream channel, wetlands, and open waters and the loss of stream channel may not exceed 1,000 linear feet.
- (iii) Small weirs and flumes constructed to record water quantity and velocity are also authorized provided the discharge is limited to 25 cubic yards.
- (iv) Seismic activities must not produce noise levels above 160dB re 1μPa within all tidal waters of the Chesapeake Bay in Maryland and its tidal tributaries for the protection of listed species.

(c) Requirements Applicable to Both Category A and Category B Activities:

- (i) This activity does not authorize drilling and the discharge of excavated material from test wells for oil and gas exploration. This activity does authorize plugging these wells.
- (ii) This activity does not authorize discharges of dredged or fill material placed for roads, pads, and other similar structures and activities.
- (iii) This activity does not authorize any permanent structures, except survey markers or monuments.
- (iv) The area in which any exploratory trench is dug must be restored to its preconstruction elevation upon completion of the work and must not drain waters of the United States. The top 6 to 12 inches of the trench should be backfilled with topsoil from the trench.
- (v) Upon completion of the study, any measuring device and any other associated features supporting the device (i.e., foundations, anchors, buoys, lines, etc.) must be removed to the maximum extent practicable and the site restored to the preconstruction elevations and revegetated with native species.

e(4) Dry Fire Hydrants:

This activity authorizes discharges of dredged or fill material associated with installation and maintenance of dry hydrants. All work authorized by this activity, including discharges, must comply with all activity-specific impact limits and requirements listed below, in addition to the general conditions of this permit. (Sections 10 and 404; all waters of the United States).

(a) Category A Impact Limits and Requirements:

(i) The total temporary and permanent impacts to waters of the United States, which includes tidal and nontidal wetlands, streams, rivers, navigable waters, and other open waters, are not to exceed 10,000 square feet and/or 200 linear feet.

(ii) Up to 25 cubic yards of sediment may be removed from the hydrant intake.

(b) Category B Impact Limits and Requirements:

The single and complete project will result in no more than a total ½ acre loss to tidal and nontidal waters of the United States, to include stream channel, wetlands, and open waters and the loss of stream channel may not exceed 1,000 linear feet.

(c) Requirements Applicable to Both Category A and Category B Activities:

- (i) Application must be submitted to MDE for Corps authorization.
- (ii) The dry hydrants must be installed for the purpose of providing water for firefighting.
- (iii) This activity does not authorize sediment removal from wetlands or submerged aquatic vegetation beds.

e(5) Clearing Debris and Windfalls:

This activity authorizes discharges of dredged or fill material associated with removal of debris and windfalls from shorelines and banks. This activity also authorizes temporary structures, work, and discharges of dredged or fill material necessary for associated construction activities, including but not limited to stream diversion devices, access fills, structures and/or fills for dewatering of construction sites, and placement of construction matting. All work authorized by this activity, including discharges, must comply with all activity-specific impact limits and requirements listed below, in addition to the general conditions of this permit (Sections 10 and 404; all waters of the United States).

(a) Category A Impact Limits and Requirements:

- (i) No application is required for Corps authorization.
- (ii) The total temporary (i.e., construction impacts including stream diversion devices, etc.) and permanent impacts to waters of the United States, which includes tidal and nontidal wetlands, streams, rivers, navigable waters, and other open waters, are not to exceed 10,000 square feet and/or 200 linear feet of streams, rivers, and other open waters.

(b) Category B Impact Limits and Requirements:

- (i) Application must be submitted to MDE for Corps authorization.
- (ii) The single and complete project will result in no more than a total ½ acre loss to tidal and nontidal waters of the United States, to include stream channel, wetlands, and open waters and the loss of stream channel may not exceed 1,000 linear feet.

- (i) This activity does not authorize stationing equipment in-stream. Work should be done from the bank or road crossing using the appropriate equipment, such as an excavator arm or boom.
- (ii) This activity does not authorize dredging, shoal removal, or river bank snagging.
- (iii) This activity authorizes temporary access roads but does not authorize the

construction of permanent access roads.

(iv) The activity must not block or impede the movements of anadromous or resident fish species. Appropriate measures must be taken to maintain near normal downstream flows and to minimize flooding. Fill must be of materials and placed in a manner that will not be eroded by expected high flows. The width of temporary fill must be limited to the minimum necessary for temporary construction access. Work should be accomplished by using stream diversion devices, other than earthen or stone cofferdams or causeways.

e(6) Reserved

e(7) Temporary Construction, Access, Stream Diversions, and Dewatering for Construction:

This activity authorizes temporary structures, work, and discharges of dredged or fill material, including stream diversion devices necessary for construction activities or repair, or access fills or dewatering of construction sites, provided that the associated primary activity is authorized by the Corps or the USCG, or for other construction activities not subject to the Corps or USCG regulations (Sections 10 and 404; all waters of the United States). Note that certain appropriate individual activities of this MDSPGP-6 include the authorization of these temporary construction impacts.

(a) Category A Impact Limits and Requirements:

- (i) The total temporary impacts to waters of the United States, which includes tidal and nontidal wetlands, streams, rivers, navigable waters, and other open waters, are not to exceed 10,000 square feet of waters of the United States and/or 200 linear feet of streams, rivers, and other open waters. The entire length of any diverted stream from the start to the endpoint of the diversion is considered impacted. (See Definitions Section for "Linear Footage of Stream Impact")
- (ii) Discharges into tidal wetlands and waters associated with temporary causeways, approach fills (except for construction mats), and cofferdams are not eligible for Category A and must be reviewed under Category B or alternate Corps permit review procedures, as appropriate.

(b) Category B Impact Limits and Requirements:

The single and complete project will result in no more than a total ½ acre loss to tidal and nontidal waters of the United States, to include stream channel, wetlands, and open waters and the loss of stream channel may not exceed 1,000 linear feet.

- (i) Application must be submitted to MDE for Corps authorization.
- (ii) For proposed activities located within the Maryland coastal plain and piedmont waters in Harford and Cecil Counties, all in-water work must be avoided from February 15 to June 15 to protect anadromous fish migration and spawning activities. If compliance with this time-of-year restriction is not practicable, the Corps must review the activity under a Category B in coordination with NMFS-HCD.
- (iii) This activity does not authorize the use of cofferdams to dewater wetlands or other aquatic areas to change their use.

- (iv) The width of the fill must be limited to the minimum necessary for the temporary road crossing.
- (v) This activity does not authorize structures or fill left in place after construction is completed.

e(8) Outfall Structures and Associated Intake Structures:

This activity authorizes structures, work, and discharges of dredged or fill material associated with the construction or modification of outfall structures and associated intake structures where the effluent from the outfall is authorized, conditionally authorized, or specifically exempted, or is otherwise in compliance with regulations issued under the National Pollutant Discharge Elimination System (NPDES) program (Section 402 of the CWA). The construction of intake structures is not authorized by this activity unless they are directly associated with an authorized outfall structure. All work authorized by this activity, including discharges, must comply with all activity-specific impact limits and requirements listed below, in addition to the general conditions of this permit (Sections 10 and 404; all waters of the United States).

(a) Category A Impact Limits and Requirements:

- (i) The total temporary and permanent impacts to waters of the United States, which includes tidal and nontidal wetlands, streams, rivers, navigable waters, and other open waters, are not to exceed 10,000 square feet and/or 200 linear feet of streams, rivers, and other open waters.
- (ii) This Category A activity does not authorize intake structures.
- (b) Category B Impact Limits and Requirements:

The single and complete project will result in no more than a total $\frac{1}{2}$ acre loss to tidal and nontidal waters of the United States, to include stream channel, wetlands, and open waters and the loss of stream channel may not exceed 1,000 linear feet.

(c) Requirements Applicable to Both Category A and Category B Activities:

- (i) Application must be submitted to MDE for Corps authorization.
- (ii) In order to minimize the effects of intakes on anadromous fish eggs and larvae, and oyster larvae, intake structures should be equipped with screening (with mesh size no larger than 2 mm) of wedge wire or another material of equal or better performance. Where feasible, intakes should be located away from spawning or nursery grounds, to minimize the impingement on, or entrainment of, eggs or larvae. In addition, intake velocities should not exceed 0.5 ft./sec.

e(9) Residential, Commercial, and Institutional Development Activities:

This activity authorizes the discharges of dredged or fill material into nontidal waters of the United States associated with residential, commercial, and institutional development activities, including the construction or expansion of residential, commercial, or institutional building foundations, building pads, and attendant features that are necessary for the use and maintenance of the structures. This activity also authorizes temporary structures, work, and discharges of dredged or fill material necessary for construction activities including but not limited to stream diversion devices, access fills, structures and/or fills for dewatering of construction sites, and placement of construction matting. Attendant features may include, but are not limited to, roads, parking lots, garages, yards, sidewalks, utility lines, stormwater management facilities, and recreational facilities such as playgrounds, playing fields, trails, and golf courses (provided the golf course is an integral part of the residential development). Residential developments include a single residence, multiple and single unit developments, and/or a residential subdivision. Examples of commercial developments include retail stores, industrial facilities, restaurants, business

parks, and shopping centers. Examples of institutional developments include schools, libraries, hospitals, places of worship, and municipal buildings (e.g., fire and police department buildings, judicial buildings, public works buildings, government office buildings, etc.). The construction of new golf courses (unless an integral part of a residential development), new ski areas, or oil and gas wells are not authorized by this activity. (Sections 10 and 404, limited to nontidal waters of the United States, including navigable nontidal Section 10 waters, e.g., Potomac and Susquehanna Rivers, etc.).

New crossings of all waters of the United States will be reviewed based on the following order of preference: (a) bridge, (b) bottomless arch culvert, and (c) pipe or box culvert. Written documentation is required to support the preferred crossing method.

(a) Category A Impact Limits and Requirements:

- (i) The total temporary and permanent impacts to nontidal waters of the United States, which includes nontidal wetlands, streams, rivers, and other open waters, are not to exceed 5,000 square feet of waters of the United States and/or 200 linear feet of nontidal streams, rivers, or other open waters.
- (ii) Category A does not authorize the discharge of fill into streams for the construction of berms for in-line (i.e., in-stream) stormwater management facilities, permanent dikes, weirs, dams, water withdrawals, or water diversions. It also does not authorize the construction of any kind of pond that would impound water into a stream or wetland. Category B or alternate Corps permit review procedures are required for construction of such ponds or stormwater management facilities.
- (iii) Limit-of-disturbance for the construction of utility lines within nontidal waters of the United States, including wetlands, must be limited to the minimum width necessary and not to exceed 30 feet in width.
- (iv) Open-cut utility installation within adjacent jurisdictional wetlands must not parallel a stream channel for more than 100 feet along the ordinary high water mark.
- (v) The top of the cable, encasement, or pipeline shall be located a minimum of 3 feet below the existing bottom elevation of the streambed. When the utility is placed in bedrock, a minimum depth of 1 foot from the lowest point in the natural contour of the streambed shall be maintained.
- (vi) This Category A activity does not authorize work under Section 10 of the Rivers and Harbors Act of 1899 in navigable waters, (e.g., Potomac River, Susquehanna River, Chesapeake Bay, all tidal tributaries, etc.), tidal wetlands, and nontidal wetlands adjacent to tidal waters. Work in tidal waters and wetlands and nontidal wetlands adjacent to tidal waters must be reviewed under Category B or alternate Corps permit review procedures, as appropriate.

(b) Category B Impact Limits and Requirements:

- (i) The single and complete project will result in no more than a total $\frac{1}{2}$ acre loss to tidal and nontidal waters of the United States, to include stream channel, wetlands, and open waters and the loss of stream channel may not exceed 1,000 linear feet.
- (ii) For all submerged utility lines across navigable waters of the United States, the cross-sectional view drawing submitted with the application shall show the utility line crossing from bank to bank in relationship to the waterway bottom. In addition, the

- location and depth of any Federally authorized navigation channel shall be shown in relation to the proposed utility line.
- (iii) As built drawings: Within 60 days of completing an activity that involves an aerial transmission line, submerged cable, or submerged pipeline across a navigable water of the United States (Section 10 waters), the permittee must furnish the Corps and the NOAA, Nautical Data Branch, N/CS26, Station 7317, 1315 East-West Highway, Silver Spring, Maryland 20910, with professional, certified as-built drawings, to scale, with control (i.e., latitude/longitude, state plan coordinates), depicting the alignment and minimum clearance of the aerial wires above the mean high water line at the time of the survey or depicting the elevations and alignment of the buried cable or pipeline across the navigable waterway (Section 10 waters).

- (i) Application must be submitted to MDE for Corps authorization.
- (ii) Directional drilling, jack and bore, missile, or similar methods are the preferred method of installation.
- (iii) Clearing of wetlands and fragmentation of large tracts of forested wetlands shall be minimized by routing utility lines outside forested wetlands and forested tracts, or on the edges of forested tracts.
- (iv) When underground utility lines are installed in streams and wetlands, the trench cannot be constructed or backfilled in such a manner as to drain waters of the United States (e.g., backfilling with extensive gravel layers; creating a French drain effect). Clay plugs, impervious membranes, or other materials may be placed in the trenches to ensure that the trench does not drain the waters of the United States through which the utility line is installed.
- (v) For utility lines installed in wetlands, the top 6 to 12 inches of the trench must be backfilled with the top 6 to 12 inches of topsoil removed from the trench.
- (vi) Exposed slopes and stream banks must be stabilized and revegetated, preferably with native, woody species, immediately after construction of the utility line is completed.
- (vii) When mechanized landclearing results in the permanent removal or conversion of a forested or scrub-shrub wetland to an herbaceous wetland in the permanently maintained utility right-of-way, compensatory mitigation is required to offset the adverse effects of the project. This is in addition to the requirement to mitigate for other permanent wetland and nontidal stream impacts resulting from the discharge of dredged or fill material. Stream relocation using nature-based techniques is generally considered to be self-mitigating.
- (viii) If not using the preferred crossing options such as use of a bridge or bottomless arch, the applicant must provide a narrative with their joint permit application that documents the measures evaluated to minimize impacts to waters of the U.S., as well as specific documentation concerning site conditions and limitations on utilizing the preferred options including cost, and engineering factors and site specific limiting factors. This documentation must also include photographs documenting site conditions.

(ix) For energy production and transmission projects involving tall structures such as wind turbines, solar power towers, overhead electrical transmission utility and power lines and other energy systems including geothermal and solar panels coordination with the DoD Military siting clearing house. Prior to the approval of the application, permittees must submit the Informal Review Response Letter from the DoD military siting clearinghouse (https://www.acq.osd.mil/dodsc/contact/dod-review-process.html) to the reviewing agencies.

e(10) New Stormwater Management Facilities:

This activity authorizes discharges of dredged or fill material into non-tidal waters of the United States for the construction of new stormwater management facilities (i.e., not the retrofit of existing facilities), including stormwater detention basins and retention basins and other stormwater management facilities; the construction of water control structures, outfall structures and emergency spillways; and the construction of new low impact development (LID) integrated management features such as bioretention facilities (e.g., rain gardens), vegetated filter strips, grassed swales, and infiltration trenches; and the construction of pollutant reduction green infrastructure features such as bioretention basins designed to reduce inputs of sediments, nutrients, and other pollutants into waters. This activity also authorizes temporary structures, work, and discharges of dredged or fill material necessary for construction activities including but not limited to stream diversion devices, access fills, structures and/or fills for dewatering of construction sites, and placement of construction matting. This activity does not authorize discharges of dredged or fill material for the construction of new stormwater management facilities or LID features into tidal waters, tidal wetlands, non-tidal wetlands adjacent to tidal waters, perennial streams or Use III or IV intermittent streams. The discharge of dredged or fill material for the construction of new stormwater management facilities and LID features proposed in other streams will be considered on a case by case basis. (Section 404; nontidal waters only).

(a) Category A Impact Limits and Requirements:

- (i) The total temporary (i.e., construction impacts including stream diversion devices, etc.) and permanent impacts to nontidal waters of the United States, including nontidal wetlands, streams, and other nontidal open waters, are not to exceed 5,000 square feet and/or 200 linear feet of streams, rivers, and other nontidal open waters.
- (ii) This Category A activity does not authorize work in nontidal navigable waters under Section 10 of the Rivers and Harbors Act of 1899, (e.g., Potomac River, Susquehanna River, etc.). Applications proposing work in applicable navigable waters under Section 10 of the Rivers and Harbors Act must be reviewed under a Category B or alternate Corps permit review procedures, as appropriate.

(b) Category B Impact Limits and Requirements:

The single and complete project will result in no more than a total ½ acre loss to nontidal waters of the United States, to include stream channel, wetlands, and open waters and the loss of stream channel may not exceed 1,000 linear feet.

- (i) Application must be submitted to MDE for Corps authorization.
- (ii) Compensatory mitigation may be required for direct adverse permanent impacts, indirect adverse impacts to waters of the U.S., including conversions of aquatic resource types, caused by the discharge of dredged or fill material that exceed 5,000 square feet and/or 200 linear feet of stream, unless a project-specific waiver is granted.
- (iii) This activity cannot be used in combination with other MDSPGP-6 activities.

e(11) Aquatic Habitat Restoration, Enhancement, and Establishment Activities associated with Compensatory Mitigation Requirements for Aquatic Resource Impacts Authorized under the MDSPGP-6

This activity authorizes discharges of dredged or fill material in waters of the U.S. and work in navigable waters of the United States associated with the restoration, enhancement, and establishment of non-tidal and tidal wetlands and riparian areas, including invasive, non-native or nuisance species control; the restoration and enhancement of non-tidal streams and other non-tidal open waters; and the rehabilitation or enhancement of tidal streams, tidal wetlands, and tidal open waters, provided those activities result in net increases in aquatic resource functions and services. The authorized activities must be designed and constructed to satisfy a compensatory mitigation requirement for activities authorized under this Maryland State Programmatic General Permit-6.

Activities authorized by this activity include: the removal of accumulated sediments: releasing sediment from reservoirs to restore downstream habitat; the installation, removal and maintenance of small water control structures, dikes, and berms, as well as discharges of dredged or fill material to restore appropriate stream channel configurations after small water control structures, dikes, and berms are removed; the installation of current deflectors; the enhancement, restoration, or establishment of riffle and pool stream structure; the placement of instream habitat structures; modifications of the stream bed and/or banks to enhance, rehabilitate, or re-establish stream meanders; the removal of stream barriers, such as undersized culverts, fords, and grade control structures. such as drain tiles, and the filling, blocking, or reshaping of drainage ditches to restore wetland hydrology; the installation of structures or fills necessary to restore or enhance wetland or stream hydrology; the construction of small nesting islands; the construction of open water area; the construction of oyster habitat over unvegetated bottom in tidal waters; shellfish seeding; activities needed to reestablish vegetation, including plowing or discing for seed bed preparation and the planting of appropriate wetland species; re-establishment of submerged aquatic vegetation in areas where those plant communities previously existed; re-establishment of tidal wetlands in tidal waters where those wetlands previously existed; mechanized land clearing to remove non-native invasive, exotic, or nuisance vegetation; and other related activities. Only native plant species shall be planted at the site. (Sections 10 and 404; all waters of the United States).

(a) Category A Limits and Requirements:

- (i) This activity authorizes compensatory mitigation activities required to offset unavoidable permanent impacts to waters and wetlands under a Category A MDSPGP-6 authorization.
- (ii) Compensatory mitigation activities to offset impacts authorized by a Category B MDSPGP-6 authorization must be reviewed by the Corps under the Category B review procedures or alternative Corps permit review procedures, as appropriate.
- (iii) The total temporary and permanent impacts to waters of the United States which includes wetlands, streams, and other open waters, associated with restoration, enhancement, and establishment activities are not to exceed 10,000 square feet and/or 200 linear feet of streams, rivers, and other open waters.
- (iv) This Category A activity does not authorize:
 - a. Compensatory mitigation activities proposed in all tidal and nontidal coastal plain streams within the State of Maryland or nontidal Piedmont streams in Harford and Cecil Counties, Maryland.
 - b. Impacts to submerged aquatic vegetation
 - c. Dam removals
 - d. Stream relocations
 - e. New ditching to eliminate mosquito breeding habitat
 - f. Losses of streambed

- g. Water impoundments
- h. This activity does not authorize activities for development of a compensatory mitigation bank site or an in-lieu fee program site.

(b) Category B Impact Limits and Requirements:

This activity authorizes compensatory mitigation activities required by the Corps and/or MDE to offset permanent impacts to waters and wetlands losses from Category B MDSPGP-6 project authorizations or compensatory mitigation activities required under a MDSPGP-6 authorization that are not eligible for Category A impact limits and requirements above.

- (i) Application required to MDE for Corps authorization.
- (ii) This activity does not authorize stream channelization activities.
- (iii) This activity does not authorize artificial reefs.
- (iv) This activity authorizes the relocation of non-tidal waters, including non-tidal wetlands and streams, on the project site provided there are net increases in aquatic resource functions and services.
- (v) Except for the relocation of non-tidal waters on the project site, this activity does not authorize the conversion of a stream or natural wetlands to another aquatic habitat type (e.g., the conversion of a stream to a wetland or vice versa) or uplands. Changes in wetland plant communities that occur when wetland hydrology is more fully restored during wetland rehabilitation activities are not considered a conversion to another aquatic habitat type.
- (vi) This activity does not authorize the relocation of tidal waters or the conversion of tidal waters or tidal wetlands to another aquatic habitat type (e.g., the conversion of tidal wetlands into open water or vice versa).
- (vii) To be authorized by this activity, the aquatic habitat restoration, enhancement, or establishment activity must be planned, designed, and implemented so that it results in aquatic habitat that resembles an ecological reference. An ecological reference may be based on the characteristics of one or more intact aquatic habitats or riparian areas of the same type that exist in the region. An ecological reference may be based on a conceptual model developed from regional ecological knowledge of the target aquatic habitat type or riparian area. The Corps or MDE as applicable must approve of the selection of a reference site or the conceptual model used to identify reference standards.
- (viii) Shellfish seeding activities, such as the placement of shell material or any other habitat development or enhancement, are restricted to shellfish species that are native to that waterbody.
- (ix) The introduction or spread of invasive or other non-native plant or animal species on the project site caused by the authorized work shall be avoided to the maximum extent practicable. For example, construction mats and equipment must be thoroughly cleaned and free of vegetation and soil before and after use. The introduction or spread of invasive plant or animal species on the project site caused

by the authorized work must be controlled.

- (x) This activity does not authorize the reversion of an area used for a compensatory mitigation project to its prior condition, since compensatory mitigation is generally intended to be permanent.
- (xi) Compensatory mitigation activities authorized by this activity will not be used to increase the impact thresholds allowed by the acreage limits of the MDSPGP-6. For example, if an activity has an acreage limit of 0.5 acre, it cannot be used to authorize any project resulting in impacts greater than 0.5 acre of waters of the United States, even if compensatory mitigation is provided that replaces or restores some of the impacted waters.
- (xii) Compensatory mitigation projects provided to offset losses of aquatic resource functions and services must comply with the applicable provisions of 33 CFR Part 332.

f) SHORELINE AND STREAM BANK STABILIZATION ACTIVITIES:

The following activities must comply with all activity-specific impact limits and requirements, in addition to the general conditions of this permit. In general, nonstructural shoreline and bank stabilization practices are preferred over structural types of stabilization. New Tidal Revetments and Tidal Shoreline Erosion Control Structures other than Revetments:

f(1) New Tidal Revetments and Tidal Shoreline Erosion Control Structures Other than Revetments

This activity authorizes discharges of dredged or fill material associated with construction of tidal shoreline erosion control structures and construction of new tidal revetments. Examples of shoreline erosion control structures include, but are not limited to, low profile sills, breakwaters, and groins. All work authorized by this activity, including discharges, must comply with all activity-specific impact limits and requirements listed below, in addition to the general conditions of this permit. (Sections 10 and 404; limited to all tidal waters and wetlands).

(a) Category A Impact Limits and Requirements:

- (i) For new tidal revetments and tidal shoreline erosion control structures (e.g., low profile stone sills, breakwaters, etc.), the structure is limited to 500 linear feet in length along the shoreline, total impacts to waters of the United States must not exceed 5,000 square feet, and the structure must not extend more than 10 feet channelward of the mean high water shoreline.
- (ii) New tidal groins must not extend more than 25 feet channelward of the mean high water shoreline.
- (iii) This Category A activity does not authorize discharges of dredged or fill material into special aquatic sites, including intertidal mudflats, wetlands, shellfish beds, and sites that support submerged aquatic vegetation (including sites where submerged aquatic vegetation is documented to exist in the last five years), or anadromous fish spawning areas.

(b) Category B Impact Limits and Requirements:

(i) For new tidal revetments and tidal shoreline erosion control structures (e.g., low profile stone sills, breakwaters, etc.), the discharge cannot cause the loss of greater than 1/2 acre (21,780 square feet) of waters of the United States, including no more

- than 2,000 linear feet in length along the shoreline, and the structures may not extend more than 25 feet channelward of the mean high water shoreline.
- (ii) New tidal groins must not extend more than 50 feet channelward of the mean high water shoreline. Compensatory mitigation will not be required when the total amount of vegetated wetlands which is filled, in square feet, does not exceed the length of the activity along the shoreline in linear feet (e.g., 100 square feet maximum for a 100-foot-long revetment).
- (iii) The applicant shall submit documentation of shoreline condition at the project site, along with their application, using recent photographs and/or supplemental shoreline retreat or change information obtained from the Maryland Geological Survey, or other expert substantial source.
- (iv) Clearing and/or pruning of riparian trees and shrubs within the defined project area shall be minimized to the maximum extent practicable.

- (i) Application must be submitted to MDE for Corps authorization.
- (ii) No material may be placed in excess of the minimum needed for erosion protection.
- (iii) This activity does not authorize tidal marsh creation or beach nourishment projects. Tidal marsh creation and beach nourishment projects must be reviewed under Section IV.B.1.f.(2), Tidal Marsh Creation/Beach Nourishment or alternate Corps permit review procedures, as appropriate.
- (iv) This activity does not authorize the construction of new bulkheads. New bulkhead projects must be reviewed under Section IV.B.1.f.(3), New Bulkheads, or alternate Corps permit review procedures, as appropriate.
- (v) All structures constructed of stone must be clean and free of toxins.
- (vi) The activity must be constructed as close to the uplands and/or bank as structurally feasible.
- (vii) This activity does not authorize reclaiming eroded land.
- (viii) No material must be of the size or type, or is placed in any location, or in any manner, so as to impair surface water flow into or out of any wetland area.
- (ix) Filter cloth must be used, or the project must otherwise be designed and constructed to prevent soil from washing into the waterway.
- (x) The activity must be constructed with material of appropriate size or class to prevent it from being washed into the waterway.
- (xi) Any new revetment or tidal shoreline erosion control structure must be constructed parallel to the uplands, other than groins and returns on stone sills.
- (xii) The tidal groin must be constructed with vents/windows or as a low-profile structure so as to minimize impacts to the littoral drift.

(xiii) Tidal shoreline stabilization activities, including living shorelines, will be reviewed based on the following order of preference: (a) nonstructural shoreline stabilization, including beach nourishment, marsh creation, root wads, and other similar measures; (b) a combination of nonstructural and structural shoreline stabilization components; and (c) structural shoreline stabilization projects. Written documentation must be required to support the preferred stabilization method, addressing the order of preference above.

f(2) Living Shorelines/Beach Nourishment:

This activity authorizes discharges of fill material and associated shoreline protection_structures, including but not limited to, groins, wave screens, low profile stone sills, oyster reef sills, small geo-tubes, and coir logs, in subtidal and intertidal waters and tidal wetland along tidal shorelines for the construction and maintenance of living shorelines and/or beach nourishment for the purpose of shoreline erosion control only. A living shoreline has a footprint that is made up mostly of native material. It incorporates vegetation or other living, natural "soft" elements along or in combination with some type of harder shoreline structure (e.g., oyster or mussel reefs or rock sills) for added protection or stability. Living shorelines should maintain the natural continuity of the land-water interface, and retain or enhance shoreline ecological processes. Living shorelines must have a substantial biological component, either tidal fringe wetlands or oyster or mussel reef structures. Structures used to protect living shorelines should follow an order of preference that utilizes a small impact footprint. Low profile stone sills are not authorized for use with beach nourishment projects. All work authorized by this activity, including discharges, must comply with all activity-specific impact limits and requirements listed below, in addition to the general conditions of this permit (Sections 10 and 404; limited to all tidal waters and wetlands).

(a) Category A Impact Limits and Requirements:

- (i) Total impact is limited to 17,500 square feet of tidal waters of the United States.
- (ii) The fill and containment structures must not extend more than 500 linear feet in length and/or 35 feet channelward of mean high water (MHW).
- (iii) Up to 500 square feet of fill material may be placed in or adjacent to submerged aquatic vegetation (SAV) based on the five most recent years of verified SAV data derived from the Virginia Institute of Marine Science (VIMS) aerial surveys.
- (iv) The total amount of vegetated wetlands which may be filled, graded, or excavated, in square feet, may not exceed 10 times the length of the activity along the shoreline in linear feet unless the District Engineer waives this criterion by making a written determination concluding that the project will result in minimal adverse effects. All impacts to sub-tidal, inter-tidal, and/or existing wetland vegetation may require wetland planting, monitoring, adaptive management, and invasive species plans and must result in no net loss of vegetated wetlands.
- (v) This Category A activity does not authorize any discharge of dredged or fill materials for the purpose of constructing any type of compensatory mitigation, including mitigation banks, in lieu fee mitigation, and permittee-responsible mitigation.
- (vi) If stone sills are deemed appropriate for the project site, after consideration of other alternatives, their placement at the toe of constructed marsh shall be designed to facilitate ingress/egress of estuarine fauna during regular tidal cycles. The following example sill design parameters are acceptable measures to meet this condition:
- (vii) Low profile sills (with top elevation set below mean high water), particularly for low to moderate erosion energy shorelines;

- (viii) Sill windows/vents of sufficient width (at least 10-15 feet across the bottom), placed in sufficient number along the sill length, or at sill termini (e.g., one window for every 100 feet of sill); and,
- (ix) Sill window/vent designs, including (a) staggered; (b) off-set; (c) with window bottom constructed below mean low water elevation.
- (x) Projects involving breakwater structures must be reviewed as a Category B.

(b) Category B Impact Limits and Requirements:

- (i) The single and complete project will result in no more than a total ½ acre loss to tidal waters of the United States,
- (ii) The fill and channelward toe of containment structures must not extend more than 50 feet channelward of MHW.
- (iii) Activities in SAV beds must be avoided and minimized. Avoidance and minimization measures, such as relocating, reconfiguring, or eliminating a structure and/or the implementation of a time-of-year restriction for work in waters, may be required to reduce impacts to the SAV habitat. Unavoidable impacts may require compensatory mitigation.

- (i) Application must be submitted to MDE for Corps authorization.
- (ii) The living shoreline must be planted as soon as practicable, within one year, following completion of the filling operation. Native plants appropriate for current site conditions, including salinity, must be used
- (iii) The applicant must submit documentation of on-going shoreline erosion at the project site, along with their application, using recent photographs and/or supplemental shoreline retreat or change information obtained from the Maryland Geological Survey, or other expert substantial source.
- (iv) Wetland components of living shoreline projects shall be maintained as a wetland, with areal coverage by native, hydrophytic, non-nuisance species of at least 85% for three (3) consecutive years. Monitoring reports documenting areal coverage shall be submitted to the Corps annually. If 85% coverage by such species is not attained, the reasons for the failure must be documented in writing and provided to the Corps with proposed corrective measures, including replanting. Final corrective measures must be completed, as approved by the Corps.
- (v) Living shoreline projects must result in no net loss of wetlands.
- (vi) Grain size analyses for both the dredged material and placement site are required. The dredged material must be equal to or larger in grain size and character than the existing beach material, or determined otherwise to be compatible with existing site conditions acceptable to the Corps. The dredged material may not contain more than 10 percent silts and clays, or control measures such as breakwaters, groins or similar structures should be used to control movement.
- (vii) Free-standing wave screens should be designed with an appropriate spacing

- between slats and a minimum elevation of 12 inches off the bottom of the waterway. The spacing between slats and distance off the bottom of the waterway should be evaluated taking into consideration the wave energy of the project site.
- (viii) No discharges of dredged or fill material may be placed in excess of the minimum needed for erosion protection. Discharges of dredged or fill material into waters of the United States, and oyster or mussel reef structures in navigable waters, must be the minimum necessary for the establishment and maintenance of the living shoreline.
- (ix) The fill must be placed parallel to the uplands, other than groins and returns on stone sills
- (x) Clearing and/or pruning of riparian trees and shrubs within the defined project area shall be minimized to the maximum extent practicable.
- (xi) Coir logs, coir mats, stone, native oyster shell, native wood debris, and other structural materials must be adequately anchored, of sufficient weight, or installed in a manner that prevents relocation in most wave action or water flow conditions, except for extremely severe storms.
- (xii) The activity must be designed, constructed, and maintained so that it has no more than minimal adverse effects on water movement between the waterbody and the shore and the movement of aquatic organisms between the waterbody and the shore.
- (xiii) The living shoreline must be properly maintained, which may require periodic repair of sills, breakwaters, or reefs, or replacing sand fills after severe storms or erosion events. Vegetation may be replanted to maintain the living shoreline. This activity authorizes those maintenance and repair activities, including any minor deviations necessary to address changing environmental conditions.
- (xiv) Tidal shoreline stabilization activities, including living shorelines, will be reviewed based on the following order of preference: (a) nonstructural shoreline stabilization, including beach nourishment, marsh creation, root wads, and other similar measures; (b) a combination of nonstructural and structural shoreline stabilization components; and (c) structural shoreline stabilization projects. Written documentation must be required to support the preferred stabilization method, addressing the order of preference above.

f(3) New Bulkheads, including Stone Toe Protection:

This activity authorizes the construction of new bulkheads and associated backfill for the purpose of erosion protection, and includes the placement of stone toe protection. This activity also authorizes replacement of currently non-serviceable bulkheads and associated backfill. All work authorized by this activity, including discharges, must comply with all activity-specific impact limits and requirements listed below, in addition to the general conditions of this permit (Sections 10 and 404; limited to tidal waters and tidal wetlands).

(a) Category A Impact Limits and Requirements:

- (i) New bulkheads or replacement of currently non-serviceable bulkheads or associated backfill must not exceed 500 linear feet in length and shall be placed at the mean high water shoreline.
- (ii) Stone toe protection placed along the base of a new bulkhead must not extend more

- than 10 feet channelward of the bulkhead face or the minimum necessary to provide adequate stabilization, whichever is less.
- (iii) No impacts to special aquatic sites, including intertidal mudflats, vegetated marsh, and sites that support submerged aquatic vegetation (including sites where submerged aquatic vegetation is documented to exist in the last five years), or anadromous fish spawning areas are authorized by this activity.
- (iv) Only clean, non-metallic, non-organic, non-floatable fill material obtained from an upland source may be used as backfill material.

(b) Category B Impact Limits and Requirements:

- (i) This activity authorizes new bulkheads and replacement of currently non-serviceable bulkheads up to three feet channelward of the mean high water shoreline.
- (ii) Total impacts to tidal waters of the United States, including tidal wetlands, may not exceed 1/2 acre (21,780 square feet) and/or 2,000 linear feet of shoreline. Stone toe protection placed along the base of a new bulkhead must not extend more than 10 feet channelward of the bulkhead face or the minimum necessary to provide adequate stabilization, whichever is less.
- (iii) Compensatory mitigation will not be required when the total amount of vegetated wetlands which is filled, in square feet, does not exceed the length of the activity along the shoreline in linear feet (e.g., 100 square feet maximum for a 100-foot-long bulkhead).

- (i) Application must be submitted to MDE for Corps authorization.
- (ii) No material may be placed in excess of the minimum needed for erosion protection.
- (iii) The erosion control structure and backfill must be constructed as close to the uplands and/or bank as structurally feasible.
- (iv) This activity does not authorize reclaiming eroded land.
- (v) The use of stone for toe protection must be clean and free of toxins.
- (vi) No material must be of the size or type or placed in any location or in any manner, so as to impair surface water flow into or out of any wetland area.
- (vii) Filter cloth must be used or the project must otherwise be designed and constructed to prevent soil from washing into the waterway.
- (viii) The filling of wetlands behind free-standing bulkheads that have never been backfilled is prohibited as part of this activity and will require alternate Corps permit review procedures.
- (ix) Tidal shoreline stabilization activities, including living shorelines, will be reviewed based on the following order of preference: (a) nonstructural shoreline stabilization, including beach nourishment, marsh creation, root wads, and other similar measures; (b) a combination of nonstructural and structural shoreline stabilization

components; and (c) structural shoreline stabilization projects. Written documentation must be required to support the preferred stabilization method, addressing the order of preference above.

f(4) Nontidal Bank Stabilization Activities:

This activity authorizes discharges of dredged or fill material associated with installation of nontidal stream bank stabilization structures for the purpose of stream bank erosion protection. All work authorized by this activity, including discharges, must comply with all activity-specific impact limits and requirements listed below, in addition to the general conditions of this permit. Nontidal stream bank stabilization activities include in order of preference: (a) non-structural/bioengineering bank stabilization measures such as root wads, brush layering, live stakes; (b) structural measures such as rock cross vanes, j-hooks, vortex rock weirs, imbricated riprap, conventional riprap, revetments, vegetated cribwalls; and (c) gabions.

(a) Category A Impact Limits and Requirements:

- (i) The nontidal bank stabilization itself is limited to 500 feet in total length, with total impacts to nontidal waters of the United States not to exceed 10,000 square feet.
- (ii) This activity does not authorize discharges into vegetated wetlands or submerged aquatic vegetation.

(b) Category B Impact Limits and Requirements:

The single and complete project will result in no more than a total $\frac{1}{2}$ acre loss to nontidal waters of the United States, to include stream channel, wetlands, and open waters and the loss of stream channel may not exceed 1,000 linear feet.

- (i) Application must be submitted to MDE for Corps authorization.
- (ii) Discharges associated with nontidal bank stabilization projects must not exceed an average of 1 cubic yard per running foot placed along the bank below the plane of the ordinary high water mark, unless the permittee utilizes bioengineering techniques to accomplish the stream bank stabilization.
- (iii) No material may be placed in excess of the minimum needed for erosion protection.
- (iv) If stone is used, the material used must be clean stone or broken concrete. Broken concrete must be clean and free of rebar or other protruding reinforcement.
- (v) The activity must be constructed as close to the bank as structurally feasible.
- (vi) This activity does not authorize reclaiming eroded land.
- (vii) No material must be of a size, or type, or placed in any location, or in any manner, so as to impair surface water flow into or out of any waters of the United States.
- (viii) Filter cloth must be used, or the project must otherwise by designed and constructed to prevent soil from washing into the waterway.
- (ix) The activity must be constructed with material of appropriate size or class to prevent it from being washed into the waterway.

- (x) This activity does not authorize stream channelization, stream piping, or stream relocation projects. These activities may be reviewed under alternative Corps permit review procedures.
- (xi) Nontidal bank stabilization material must cover only the minimum necessary for bank stabilization, must have no more than minimal effect on the stream bottom, and should not adversely modify stream hydrology and/or channel morphology. In addition, in-stream structures shall not block the passage of aquatic species.
- (xii) Structural types of nontidal bank stabilization, such as revetments, conventional riprap, and gabions, must have voids/joints and they must be planted with live stakes, to provide additional bank stabilization and stream shading.
- (xiii) Impacts to woody vegetation resulting from soil compaction around the root zone by heavy equipment should be minimized
- (xiv) Invasive plant species shall not be used for bioengineering or vegetative bank stabilization.

g) RETURN WATER FROM UPLAND CONTAINED DISPOSAL AREAS:

This activity authorizes the discharge of return water from upland, contained dredged material disposal areas into waters of the United States. The return water from a contained disposal area is administratively defined as a discharge of dredged material by 33 CFR 323.2(d), even though the disposal itself occurs on the upland and does not require a Section 404 permit. This activity satisfies the technical requirement for a Section 404 permit for the return water where the quality of the return water is controlled by the State through the Clean Water Act Section 401 certification procedures. The dredging activity may require a Section 404 permit (33 CFR 323.2(d)), and will require a Section 10 permit if located in navigable waters of the United States (Section 404 only; all waters of the United States).

(a) Category A Requirements:

No application is required for Corps authorization.

(b) Category B Requirements:

See Section II.D. for when an application is required to be submitted for Corps review.

h) Private Landowner Oyster Gardening:

All work authorized by this activity must comply with all activity-specific impact limits and requirements, in addition to the general conditions of this permit. This activity authorizes cages placed on the bottom substrate and floats placed at the water's surface or within the water column by riparian landowners for purposes of growing oysters for personal use or to assist in restoration efforts, subject to the activity-specific impact limits and requirements, and the general conditions of this general permit (Section 10; limited to tidal waters of the United States).

(a) Category A Impact Limits and Requirements:

- (i) No application is required for Corps authorization.
- (ii) This Category A activity does not authorize activities within 50 feet of existing or mapped SAV beds
- (iii) This Category A activity does not authorize the installation of vertical lines.
- (b) Category B Impact Limits and Requirements:

See Section II.D for when an application is required to be submitted for Corps review.

- (i) The surface area of the floats or cages must not exceed 200 square feet of total coverage of the water column.
- (ii) The native eastern oyster (*Crassostrea virginica*) shall be the species used in the oyster aquaculture activity in the floats.
- (iii) The floats or cages must be attached to existing structures (e.g., piers, pilings, bulkheads, etc.) that are connected to the riparian owner's fastland.
- (iv) The riparian owner shall avoid alignment and placement of the structures in such a manner that they would interfere with navigation by the general public.
- (v) The riparian owner shall avoid alignment and placement of the structures in such a manner that they would interfere with ingress and egress from adjacent properties and must be situated to comply with locally established property setback requirements, if any.
- (vi) The riparian owner shall clearly mark the floats or cages with his or her name and address.
- (vii) If the applicant wishes to include any navigational markers as part of the project, the applicant must prepare and provide for U.S. Coast Guard approval, a Private Aids to Navigation application CG-2554. The form can be found at this link: http://www.uscg.mil/forms/cg/CG_2554.pdf.
- (viii) The riparian owner shall recover all storm-damaged, accident damaged, or dislodged equipment within 48 hours after it is dislodged and shall dispose of such equipment in accordance with State and local ordinance.
- (ix) The riparian owner shall not cover, dredge, or otherwise alter or destroy any submerged aquatic vegetation or tidal wetlands, as a result of the deployment and/or storage of the floats and other equipment associated with the aquaculture operation.
- (x) The riparian owner shall not commercially harvest, sell, or market any of the shellfish for human consumption.
- (xi) The riparian owner shall not use chemical therapeutics to treat shellfish held or raised under this authorization for diseases, parasites, or to enhance the physical condition of the shellfish.
- (xii) The riparian owner shall not possess a total number of shellfish that exceed 10,000 per site.
- (xiii) The riparian owner shall obtain oyster seed from a Maryland vendor or obtain an approved Shellfish Import Permit from the MD DNR.
- (xiv) The riparian owner must not collect or release oysters without having obtained beforehand a valid Collection or Stocking permit from MD DNR.
- (xv) This activity does not authorize artificial reefs.

- (xvi) This activity does not authorize impoundments and semi-impoundments of waters of the United States.
- (xvii) The riparian owner shall maintain accurate records on the amount of shellfish placed in structures or floats and record the disposition of the shellfish. Reports shall be submitted annually and include name and address of riparian owner, location of floats, amount of shellfish raised, and final use (resource enhancement, restoration, or consumption by the riparian owner or others), including the location shellfish were moved to for enhancement or restoration activities. Reports shall be submitted to the State Aquaculture Coordinator by December 31 annually.

V. DEFINITIONS:

The following terms are defined for the purposes of the MDSPGP-6:

Adjacent Wetlands: "Adjacent wetlands" are defined in 33 C.F.R. 328.3(c)(1). .

Anadromous Fish: Anadromous fish are born in freshwater, spend most of their lives in saltwater (ocean), and return to freshwater to spawn. Common Chesapeake Bay area species include alewife and blueback herring, American and hickory shad, American sturgeon, and striped bass.

Best Management Practices: Best Management Practices (BMPs) are policies, practices, procedures, or structures implemented to mitigate the adverse environmental effects on surface water quality resulting from development. BMPs are categorized as structural or non-structural.

Breakwater: A structural shoreline stabilization measure comprised of a segmented or non-segmented stone structure that is typically placed offshore parallel to the shoreline and designed to dissipate wave energy and reduce erosion.

Catadromous Fish: Catadromous fish, such as American eel, are opposite from anadromous fish in that they live in freshwater and enter saltwater to spawn.

Compensatory Mitigation: The restoration (re-establishment or rehabilitation), establishment (creation), enhancement, and/or in certain circumstances, preservation of aquatic resources for the purposes of offsetting unavoidable adverse impacts which remain after all appropriate and practicable avoidance and minimization has been achieved as referenced 33 C.F.R. 332.2.

Construction Mats: Construction, swamp and timber mats (herein referred to as "construction mats") are generic terms used to describe structures that distribute equipment weight to prevent wetland damage while facilitating passage and providing work platforms for workers and equipment. They are comprised of sheets or mats made from a variety of materials in various sizes. A timber mat consists of large timbers bolted or cabled together. Corduroy roads, which are not considered to be construction mats, are cut trees and/or saplings with the crowns and branches removed, and the trunks lined up next to one another. Corduroy roads are typically installed as permanent structures. Like construction mats, they are considered as fill whether they are installed temporarily or permanently.

Currently Serviceable: Useable as is or with some maintenance, but not so degraded as to essentially require reconstruction.

Discharge of Dredged Material: The term "Discharge of Dredged Material" is defined at 33 CFR 323.2(d).

Discharge of Fill Material: The term "Discharge of Fill Material" is defined at 33 CFR 323.2(f).

Enhancement: The manipulation of the physical, chemical, or biological characteristics of an aquatic resource to

heighten, intensify, or improve a specific aquatic resource function(s). Enhancement results in the gain of selected aquatic resource function(s), but may also lead to a decline in other aquatic resource function(s). Enhancement does not result in a gain in aquatic resource area as defined as in 33 C.F.R. §332.2.

Ephemeral stream: An ephemeral stream has flowing water only during, and for a short duration after, precipitation events in a typical year. Ephemeral stream beds are located above the water table year-round. Groundwater is not a source of water for the stream. Runoff from rainfall is the primary source of water for stream flow.

Establishment (**Creation**): The manipulation of the physical, chemical, or biological characteristics present to develop an aquatic resource that did not previously exist at an upland site (e.g., wetlands on an upland site). Establishment results in a gain in aquatic resource area and functions.

Federally Authorized Civil Works Project: A project which has been demonstrated to be in the Federal Government's interest and authorized by the Congress that provides infrastructure such as dams and reservoirs, flood risk reduction, ecosystem restoration, hydropower or navigation.

Fill Material: The term "fill material" is defined at 33 CFR 323.2(e).

High Tide Line: A high tide line is the line of intersection of the land with the water's surface at the maximum height reached by a rising tide as determined by actual data, other physical characteristics, or by other suitable means to delineate the general height reached by a rising tide. The line encompasses spring high tides and other high tides that occur with periodic frequency but does not include storm surges (33 CFR 328.(c)(4)

Historic Property: Any prehistoric or historic district, site, building, structure, or object included in, or eligible for inclusion in, the National Register of Historic Places maintained by the Secretary of the Interior. This term includes artifacts, records, and remains that are related to and located within such properties. The term includes properties of traditional religious and cultural importance to an Indian tribe or Native Hawaiian organization and that meet the National Register criteria (36 CFR 800.16; see also 36 CFR part 60 for National Register criteria).

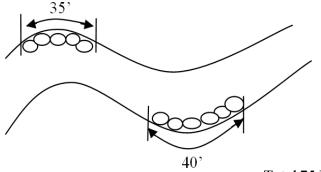
Independent Utility: A test to determine what constitutes a single and complete non-linear project for the MDSPGP-6. A project is considered to have independent utility if it would be constructed absent the construction of other projects in the project area. Portions of a multi-phase project that depend upon other phases of the project do not have independent utility. Phases of a project that would be constructed even if the other phases are not built can be considered as separate single and complete projects with independent utility.

Indirect Impacts: Effects that are caused by the activity and are later in time or farther removed in distance, but are still reasonably forseeable.

Intermittent Stream: An intermittent stream has flowing water during certain times of the year, when groundwater provides water for stream flow. During dry periods, intermittent streams may not have flowing water. Runoff from rainfall is a supplemental source of water for stream flow (77 FR 34, p.10289).

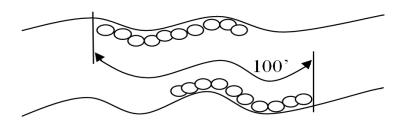
Linear Footage of Stream Impact: For categorical determinations (e.g., 200 linear feet or 500 linear feet) involving stream impacts, the linear footage of stream impact should be measured as shown in the following plan view drawings (this is not used for calculating impacts to wetlands and open water impoundments which are based on square feet):

a. For regulated work on one stream bank, the linear footage of a stream impact should be measured along the bank being impacted. When both streams banks are being impacted at separate locations, the linear footage of stream impact is also measured along the banks being impacted.



Total 75 Linear Feet

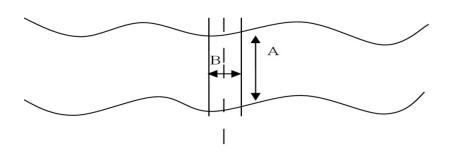
b. For regulated work proposed along both stream banks, where at least a portion of the work on the opposing stream bank is overlapping, the linear footage of stream impact should be measured along the centerline of the stream.



Total 100 Linear Feet

c. For transverse impacts (perpendicular to the stream bank), the linear footage of stream impact should be measured from the top of bank to the top of the opposite bank and from the upstream to downstream limits of work. The linear footage of stream impact, for categorical determination, is the greater of these two measurements.

Road Crossing

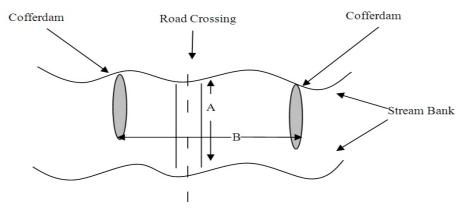


A (width) or B (length) whichever is greater.

d. Dewatering – if work involves dewatering of a stream channel, measure the centerline of the stream

channel that is impacted through filling, dewatering, and/or flooding, and measure from top of stream bank to top of stream bank. The linear footage of stream impact, for categorical determination, is the greater of these two measurements.

A (width) or B (length) whichever is greater.



Linear Projects: A linear project is a project constructed for the purpose of getting people, goods, or services from a point of origin to a terminal point, which often involves multiple crossings of one or more waterbodies at separate and distant locations (e.g., highways, gas pipelines, fiber optic lines, railways, waste water pipelines, utility lines, etc).

Loss of Waters of the United States: Waters of the United States that are permanently adversely affected by filling, flooding, excavation, or drainage because of the regulated activity. The loss of stream bed includes the acres of stream bed that are adversely affected by filling or excavation because of the regulated activity. Permanent adverse effects include permanent discharges of dredged or fill material that change an aquatic area to dry land, increase the bottom elevation of a waterbody, or change the use of a waterbody. For purposes of the MDSPGP-6, the acreage of loss of waters of the United States is a threshold measurement for determining whether a project may qualify for authorization under the MDSPGP-6. It is not a net threshold that is calculated after considering compensatory mitigation that may be used to offset losses of aquatic functions and services. Waters of the United States temporarily filled, flooded, excavated, or drained, but restored to pre-construction contours and elevations after construction, are not included in the measurement of loss of waters of the United States. Impacts resulting from activities eligible for exemptions under Section 404(f) of the Clean Water Act are not considered when calculating the loss of waters of the United States (77 FR 34, p.10289).

Low Profile Sill: A low profile offshore structure whose crest is no more than 1 foot above the elevation of the mean high water line, designed to retain sand and marsh on its landward side.

Mean High Water: In coastal areas, the line on the shore reached by the plane of the mean (average) high water. For precise determination, it must be established by survey with reference to the available tidal datum, preferably over a period of 18.6 years. Less precise methods, such as observation of the "apparent shoreline" which is determined by reference to physical markings, lines of vegetation, or changes in type of vegetation, may be used for estimate purposes.

Navigable Waters of the United States: Those waters that are subject to Section 10 of the Rivers and Harbors Act of 1899. These waters are defined at 33 CFR part 329.4.

Nontidal Wetland: A nontidal wetland is a wetland that is not subject to the ebb and flow of tidal waters. Nontidal wetlands contiguous to tidal waters are located landward of the high tide line (i.e., the spring high tide line.

Open Water: For purposes of the MDSPGP-6, an open water area is any area that, during a year with normal patterns of precipitation, has water flowing or standing above ground to the extent that an ordinary high water mark can be determined. Aquatic vegetation within the area of standing or flowing water is either non-emergent, sparse,

or absent. Vegetated shallows are considered to be open waters. The term "open water" includes oceans, bays, rivers, streams, lakes, and ponds.

Ordinary High Water Mark: The line on the shore established by the fluctuations of water and indicated by physical characteristics such as clear, natural line impressed on the bank, shelving, changes in the character of soil, destruction of terrestrial vegetation, the presence of litter and debris, or other appropriate means that consider the characteristics of the surrounding areas.

Perennial Stream: A perennial stream has surface flowing water continuously year-round during a typical year.

Permanent Conversion - The term as used in this document refers to the permanent conversion of a specific wetland type to another wetland type. For example, converting a forested wetland to a permanent emergent wetland would be considered a permanent conversion, in association with a regulated activity. Such conversion may result in the permanent loss of certain functions and services that may require compensatory mitigation. These areas are typically manipulated over time by human activity to prevent their return to preconstruction wetland type, and includes areas that are manipulated by mowing, cutting, and/or herbicide use. Permanent conversion does not include areas that are allowed to return to their preconstruction condition either naturally or through some type of restoration activity.

Permanent Impacts: Waters of the United States that are indefinitely filled, flooded, excavated, or drained as a result of the regulated activity. Permanent impacts may or may not be considered a loss of waters of the United States, as defined above, since some permanent impacts, such as those associated with certain bank stabilization activities and stream/wetland enhancement projects, may not have a permanent adverse effect.

Personal Watercraft: In accordance with COMAR 08.18.02.04, a personal watercraft is a "Class A" vessel, as defined by the U.S. Coast Guard in 46 CFR §24.10-17, which "(a) has an inboard motor which uses an internal combustion engine powering a water-jet pump as its primary source of motive propulsion; (b)is designed with the concept that the operator and passenger ride on the outside surfaces of the vessel as opposed to riding inside the vessel; ; (c) has the probability that the operator and passenger may, in the normal course of use, fall overboard; and (d) is designed with no open load-carrying area which would retain water."

Practicable: Available and capable of being done after taking into consideration cost, existing technology, and logistics in light of overall project purposes.

Preservation: The removal of a threat to, or preventing the decline of, aquatic resources by an action in or near those aquatic resources. This term includes activities commonly associated with the protection and maintenance of aquatic resources through the implementation of appropriate legal and physical mechanisms. Preservation does not result in a gain of aquatic resource area or functions (33 CFR 332.2).

Previously Authorized: Previously authorized indicates that a Department of the Army permit or verification issued the structure or fill at some point in the past.

Re-establishment: The manipulation of the physical, chemical, and biological characteristics of a site with the goal of returning natural/historic functions to a former aquatic resource. Re-establishment results in rebuilding a former aquatic resource and results in a gain in aquatic resource area and functions (33 CFR 332.2).

Rehabilitation: The manipulation of the physical, chemical, and biological characteristics of a site with the goal of repairing natural/historic functions to a degraded aquatic resource. Rehabilitation results in a gain in aquatic resource function, but does <u>not</u> result in a gain in aquatic resource area (33 CFR 332.2).

Restoration: The manipulation of the physical, chemical, and biological characteristics of a site with the goal of returning natural/historic functions to a former or degraded aquatic resource. For the purpose of tracking net gains in aquatic resource area, restoration is divided into two categories: re-establishment and rehabilitation (33 CFR 332.2).

Single and Complete Linear Project: A linear project is a project including all attendant features, constructed for the purpose of getting people, goods, or services from a point of origin to a terminal point, which often involves multiple crossings of one or more waterbodies at separate and distinct locations. The term "single and complete project" is defined as that portion of the total linear project proposed or accomplished by one owner/developer or partnership or other association of owners/developers that includes all crossings of a single water of the United States (i.e., a single waterbody) at a specific location. For linear projects crossing a single or multiple waterbodies several times at separate and distinct locations, each crossing is considered a single and complete project; therefore, the Category B eligibility thresholds will apply to each separate crossing. However, individual channels in a braided stream or river, or individual arms of a large, irregularly shaped wetland or lake, etc. are not separate waterbodies, and crossings of such features cannot be considered separately.

Single and Complete Project (Non-Linear Projects): For non-linear projects, the term "single and complete" project means the total project proposed or accomplished by one owner/developer or partnership or other association of owners/developers.. A single and complete non-linear project must have independent utility (see definition of "independent utility"). Single and complete non-linear projects may not be "piecemealed" to avoid the limits in a MDSPGP-6 authorization.

Special Aquatic Sites: Wetlands, mudflats, vegetated shallows (including SAV), coral reefs, riffle and pool complexes, sanctuaries, and refuges under the 404(b)(1) Guidelines, as defined at 40 CFR 230.40 through 230.45.

Submerged Aquatic Vegetation: Submerged Aquatic Vegetation (SAV) is a type of vegetated shallows that are permanently inundated areas that under normal circumstances which support communities of rooted aquatic vegetation, as specified in 40 CFR 230.43.

Temporary Impacts: For the purpose of MDSPGP-6, temporary impacts include, but are not limited to, waters of the U.S. that are filled, flooded, excavated, or drained for a limited period of time, and restored to pre-construction contours and elevations after construction. The affected areas must be revegetated as appropriate. Temporary fill and the use of mats are both considered a discharge of fill material and must be included in the quantification of impact area authorized by the MDSPGP-6.

Stream Channelization: The manipulation of a stream's course, condition, capacity, or location that causes more than minimal interruption of normal stream processes. A channelized stream remains a water of the United States (77 FR 34, p. 10290).

Tidal Wetland: A tidal wetland is a wetland (i.e., a water of the United States) that is inundated by tidal waters. The definitions of a wetland and tidal waters can be found at 33 CFR 328.3(c)(16) and 33 CFR 328.3(c)(11), respectively. Tidal waters rise and fall in a predictable and measurable rhythm or cycle due to the gravitational pulls of the moon and sun. Tidal waters end where the rise and fall of the water surface can no longer be practically measured in a predictable rhythm due to masking by other waters, wind, or other effects. Tidal wetlands are located channelward of the high tide line (i.e., spring high tide line) and are inundated by tidal waters two times per lunar month, during spring high tides (77 FR 34, p. 10290).

Waters of the United States and Navigable Waters of the United States: Waters of the United States is defined at 33 CFR 328.3, and for the purpose of this document, the use of the term "waters of the United States" is inclusive of navigable waters of the United States (33 CFR 329.4).

VI. ALTERNATE CORPS PERMIT REVIEW:

Activities that require DA authorization, but that do not meet the terms and/or conditions of the MDSPGP-6 are ineligible for authorization/verification under the MDSPGP-6 and will be reviewed under alternate Corps permit procedures. However, during the alternate Corps permit review, the Corps may determine that the proposed adverse environmental effects have been reduced to minimal and the proposed project meets the terms and conditions of the MDSPGP-6. At that time, the Corps may verify MDSPGP-6 eligibility for the project.

Not withstanding compliance with the terms and conditions of the MDSPGP-6, the Corps retains discretionary

authority to require an alternate Corps permit review for any project under any categories of the MDSPGP-6 based on concerns for the aquatic environment or for any other public interest factor. This authority may be invoked on a case-by-case basis during the review process for Category B activities whenever the Corps determines that, based on the concerns stated above, the potential consequences of the proposed project warrant individual review. In some rare instances, the Corps may have concerns for the aquatic environment or for any other public interest factor pertaining to a specific proposed project, which has already received a case-specific verification as a Category A activity. In order to evaluate this project under an alternate Corps permit review, the verification must be suspended in accordance with Section VIII.E of the MDSPGP-6.

Whenever the Corps notifies an applicant that an alternate Corps permit may be required, authorization under the MDSPGP-6 is voided. No work may be conducted until the individual Corps permit is obtained, or until the Corps notifies the applicant that further review has demonstrated that the work may proceed under the MDSPGP-6.

If a project is ineligible under the terms and conditions of the MDSPGP-6, the Corps will notify MDE and the applicant that the project will require further evaluation under alternate Corps permit procedures, including a public interest review. All information submitted by the applicant for MDSPGP-6 review will also be used by the Corps for the alternate Corps permit review. Individual WQC and CZC determination may be required for projects alternatively reviewed. Water Quality Certification and CZC may be included as part of MDE's tidal wetlands or nontidal wetlands and waterways authorizations.

VII. GENERAL CONDITIONS:

To qualify for MDSPGP-6 authorization, the prospective permittee must comply with the following general conditions, as applicable, in addition to any activity-specific impact limits and requirements identified in the Description of MDSPGP-6 Authorized Activities, and any case-specific special conditions imposed by the Corps.

- 1. **Other Permits**: Authorization under the MDSPGP-6 does not obviate the need to obtain other Federal, State, or local authorizations required by law or to comply with all Federal, state or local laws.
- 2. **Minimal Effects:** Projects authorized by the MDSPGP-6 shall have no more than minimal individual and cumulative adverse environmental effects, as determined by the Baltimore District.
- 3. **Single and Complete Projects:** The activity must be a single and complete project. The same NWP cannot be used more than once for the same single and complete project.
- 4. **Use of Multiple MDSPGP-6 Activities:** More than one MDSPGP-6 activity may be used to authorize a single and complete project. However, the specific requirements, including all activity-specific requirements and impact thresholds, must be met for each MDSPGP-6 activity and the total extent of project impacts must not exceed the acreage and/or linear foot limit of the MDSPGP-6 activity with the highest specified acreage and/or linear foot limit. If only one of the MDSPGP-6 activities used to authorize the single and complete project has a specified acreage and/or linear foot limit, the total authorized impacts to waters of the United States cannot exceed the highest specified acreage and/or linear foot limit. For example, if a road crossing is authorized under Category B-(d)(1) with an associated nontidal bank stabilization authorized under Category B-f(4), the maximum acreage loss of waters of the United States for the single and complete project cannot exceed ½ acre and/or 1,000 linear feet in total length. The road crossing and nontidal bank stabilization activities must still meet all Category B activity-specific requirements, impact thresholds, and the General Conditions of the MDSPGP-6.

A single and complete project with multiple impacts, which may be eligible for authorization under a Category A and a Category B activity, requires an application submittal to the Corps and review under the MDSPGP-6 Category B verification procedures. All specific requirements, including the activity-specific requirements and impact thresholds of the Category A activity and the Category B activity must be met and the total extent of project impacts must not exceed the total acreage and/or linear foot limit of the MDSPGP-6 activity with the highest specified acreage and/or linear foot limit. For example, if a road crossing is authorized under Category A-d(1) with an associated nontidal bank stabilization authorized under Category B-f(4), the

maximum total impact limits to waters of the United States for the road crossing cannot exceed 5,000 square feet or 200 linear feet in stream impact, and the total acreage of loss of waters of the United States due to the road crossing and bank stabilization activities cannot exceed ½ acre and 1,000 linear feet. The road crossing activity must meet the Category A activity-specific requirements and impact thresholds, the nontidal bank stabilization activity must meet the Category B activity-specific requirements and impact thresholds, and the single and complete project must meet the General Conditions of the MDSPGP-6.

- 5. **Permit On-Site:** The permittee shall ensure that a copy of the MDSPGP-6 and the accompanying authorization letter are at the work site at all times. These copies must be made available to any regulatory representative upon request. Although the permittee may assign various aspects of the work to different contractors or sub-contractors, all contractors and sub-contractors shall be expected to comply with all conditions of any general permit authorization.
- 6. Authorized Activities in Navigable Waters Subject to Section 10 of the Rivers and Harbors Act of 1899:
 - a. No activity may cause more than a minimal adverse effect on navigation.
 - b. All activities must comply with the *Baltimore District Minimum Setback Guidance for Structures Along Federally Authorized Channels*. Please see the Baltimore District's webpage to view this guidance: https://www.nab.usace.army.mil/Portals/63/docs/Regulatory/Pubs/spn11-17.pdf.
 - c. The permittee understands and agrees that, if future operations by the United States require removal, relocation, or other alteration of the structure or work herein authorized, or if, in the opinion of the Secretary of the Army or his authorized representative, said structure or work shall cause unreasonable obstruction to the free navigation of the navigable water, the permittee will be required, upon due notice from the Corps, to remove, relocate, or alter the structural work or obstructions caused thereby, without expense to the United States. No claim shall be made against the United States on account of any such removal or alteration.
 - d. The permittee acknowledges the possibility that the structure permitted herein may be subject to damage by wave wash from passing vessels and/or ice flows within the waterway. The issuance of this permit does not relieve the permittee from taking all proper steps to ensure the integrity of the structure permitted herein and the safety of vessels moored thereto from damage by wave wash and/or ice flows, and the permittee shall not hold the United States liable for such damage.
 - e. The permittee must install and maintain, at his/her expense any safety lights, markers, and/or signals prescribed by the USCG, through regulations or otherwise, on the authorized facilities and/or structures. The permittee must contact the Commander (AOWW), Fifth Coast Guard District, Federal Building, 431 Crawford Street, Portsmouth, Virginia, 23704, to ascertain the need for obstruction lights. Prior to commencing the construction or installation of an authorized structure in navigable waters of the United States, the permittee must submit a "Private Aids to Navigation Application" (CG-2554) to the Commander of the USCG and receive approval. This form can be found at: http://www.uscg.mil/forms/cg/CG_2554.pdf. The permittee must provide a copy of the USCG's approval to the Corps within 30 days of the date of receipt.
 - f. The permittee must provide location coordinates of the authorized structures, including minimum depth and other pertinent information to the USCG and request that a Local Notice to Mariners is issued regarding the authorized work.

7. For Aerial Transmission Lines Across Navigable Waters:

a. The following minimum clearances are required for aerial electric power transmission lines crossing navigable waters of the United States. These clearances are related to the clearances over the navigable channel provided by existing fixed bridges, or the clearances which would be required by the USCG for new fixed bridges, in the vicinity of the proposed aerial transmission line. These clearances are based on the low point of the line under conditions producing the greatest sag, taking into consideration temperature, load, wind, length of span, and type of supports as outlined in the National Electrical Safety Code:

NOMINAL SYSTEM VOLTAGE (kV)	Minimum additional clearance (ft.) above clearance required for bridges.
115 and below	20
138	22
161	24
230	26
350	30
500	35
700	42
750-765	45

- b. Clearances for communication lines, stream gauging cables, ferry cables, and other aerial crossings must be a minimum of ten feet above clearances required for bridges, unless specifically authorized otherwise by the District Engineer.
- c. Corps Regulation ER 1110-2-4401 prescribes minimum vertical clearances for power and communication lines over Corps lake projects. In instances where both the National Electrical Safety Code requirements and ER 1110-2-4401 apply, the greater minimum clearance is required.
- d. All proposed work shall comply with the most current version of the Baltimore District's *Minimum Setback Guidance for Structures Along Federally Authorized Channels* on the Baltimore District Regulatory website at: https://www.nab.usace.army.mil/Portals/63/docs/Regulatory/Pubs/spn11-17.pdf.
- 8. Historic Properties: Any activity authorized by the MDSPGP-6 shall comply with Section 106 of the National Historic Preservation Act. When an application submittal is required. Maryland Department of the Environment, in cooperation with the Maryland Historic Trust (MHT), shall conduct an initial review and notify the Corps if any archaeological or other cultural resources are in the vicinity of the project. The Corps may require applicants to perform a survey of archaeological and historical resources in the project area. The Corps shall determine whether National Historic Preservation Act Section 106 consultation is required. When an application submittal is not required for MDSPGP-6 authorization, the applicant must coordinate with the Maryland Historical Trust concerning historic properties that might be affected by the proposed activity. The applicant must notify the Corps if they have knowledge that the activity might affect any historic properties listed or eligible for listing, or that the applicant has reason to believe may be eligible for listing on the National Register of Historic Places. Upon discovery of any previously unknown historic, cultural, or archeological resources or remains while accomplishing the activity authorized by this permit, the permittee must immediately notify the Corps of what has been found, and avoid construction activities that may affect the resources or remains until the required coordination has been completed. The Corps will initiate the Federal, Tribal, and state coordination required to determine if the items or remains warrant a recovery effort or if the site is eligible for listing in the National Register of Historic Places. The permittee shall not begin or continue work until notified by the District Engineer that the requirements of the National Historic Preservation Act have been satisfied and that the activity may proceed. Information on the location and existence of historical resources can be obtained from the MHT, Office of Preservation Services, and the National

Register of Historic Places. The Corps will conclude all tribal coordination in accordance with the District's tribal coordination procedures prior to verifying an activity authorized by MDSPGP-6.

- 9. **Tribal Rights:** No activity or its operation may impair reserved tribal rights, including but not limited to, reserved water rights and treaty fishing and hunting rights.
- 10. **National Lands:** Activities authorized by the MDSPGP-6 shall not impinge upon the value of any Federal land, including but not limited to, National Wildlife Refuges, National Forests, National Parks, National Marine Sanctuaries, or any area administered by the FWS, U.S. Forest Service, or National Park Service (e.g., Assateague Island National Seashore). Resources can be identified on the "Federal Lands" layer within MERLIN (https://gisapps.dnr.state.md.us/MERLIN/index.html)
- 11. **Endangered Species:** The MDSPGP-6 does not authorize any activity that might directly or indirectly affect a threatened or endangered species or a species proposed for such designation, as identified under the Federal ESA; or which may directly or indirectly destroy or adversely modify the critical habitat of such species unless and until appropriate coordination with the applicable resource agency(s) is complete and all such issues are resolved in accordance with the applicable regulations and procedures. Applicants may conduct an initial review for ESA resources, including FWS and/or NMFS species and critical habitat, utilizing the appropriate website(s) provided below.

MDE, in cooperation with MD DNR, shall conduct an initial review and notify the Corps and FWS or NMFS if any Federally-listed species or critical habitat is likely to be in the vicinity of the project. The Corps shall determine if consultation with FWS or NMFS is required under Section 7 of the ESA. If consultation is required, the applicant, after notification, shall not begin or continue work until notified by the Corps that the requirements of the ESA have been satisfied and that the activity is eligible for authorization.

Information on threatened and endangered species and their critical habitat can be obtained from the offices of the FWS and NMFS or their web pages at: http://www.fws.gov/chesapeakebay/EndSppWeb/ProjectReview/Index.html, and, https://www.greateratlantic.fisheries.noaa.gov/protected/section7/guidance/maps/index.html respectively.

- 12. Interactions with National Marine Fisheries Service Federally Threatened or Endangered Species:

 Any interaction between a sea turtle or any species listed now or in the future under Federal law as a threatened or endangered species ("listed species") (e.g., North Atlantic right whale, humpback whale, shortnose sturgeon) and the vessels associated with the project must be reported to the NMFS as follows: If the animal appears alive and uninjured (i.e., breathing normally, no visible wounds, movement uninhibited), the permittee or its representative must report the incident to the NMFS Northeast Region Marine Mammal and Sea Turtle Stranding and Entanglement Hotline at (866) 755-6622 within 24 hours of returning from the trip on which they made the discovery. If the animal requires assistance, or appears to be injured (i.e. bleeding, gasping for air, etc.) or dead, the permittee or its representative must immediately call the Entanglement Hotline so the appropriate rehabilitation or stranding network representative can be contacted. The applicant shall also notify the Corps of all correspondence and interaction with the NMFS within two calendar days. Additional information about any Federally threatened or endangered species may be obtained online at: http://www.nero.noaa.gov/prot_res/esp/. An interaction is defined as an entanglement or capture of a listed species or a strike/direct contact between vessels or equipment used for the project and a listed species.
- 13. **Vessel Buffer:** When listed species are sighted, vessels must attempt to maintain a distance of 50 yards (150 feet) or greater between the animal and the vessel whenever possible. State and Federal regulations prohibit approaching a right whale within a 500 yard (1,500 foot) buffer zone. Any vessel finding itself within the 500 yard (1,500 foot) buffer zone created by a surfacing right whale must depart immediately at a safe, slow speed. If other listed species are detected, vessels will reduce their speeds to 10 knots or to the maximum extent practicable to ensure human safety. If listed species are sighted off of a moving dredge, intentional approaches within 100 yards (300 feet) of the animal must be avoided. Vessels must reduce speeds to 4 knots or the lowest speed practicable to ensure human safety. Any interactions must be reported

to the NMFS (https://www.fisheries.noaa.gov/report).

- 14. Best Management Practices Applicable to Category A and Category B Activities within Tidal Waters and Wetlands:
 - a. Pile Driving for Category A Activities: For the protection of listed species, pile driving methods must maintain noise level thresholds not to exceed 150 db re 1 μPa RMS or 206 dB peak re 1μPa and must meet **one** of the following conditions:
 - 1. Plastic or concrete piles must be less than 12 inches in diameter when a cushioned impact hammer or vibratory hammer is utilized for installation.
 - 2. Timber piles must be 12 inches or less in diameter when a vibratory hammer is utilized for installation.
 - 3. Vinyl or timber sheet piles must be 24 inches or less in width, as measured from the outer edge of corrugation to the inner edge of corrugation, when a cushioned impact hammer or vibratory hammer is used.
 - 4. Pile driving activities must be located within freshwater tributaries or within tidal or nontidal wetlands.
 - 5. Piles of any size/type with any hammer method must be installed behind diversion structures or in the dry when the tide is out in the intertidal zone.
 - 6. Piles of any size/type with any hammer method must be installed between November 30 and March 15.

(**Note:** Any pile driving activity that does not meet one of the conditions above must be reviewed by the Corps as a Category B activity or an alternate Corps permit review process, as appropriate.)

- b. **Pile Driving for Category A and Category B Activities**: For Category A and Category B activities, pile driving must be initiated with a soft start each day of pile driving, building up power slowly from a low energy start-up over a 20 minute period to allow for fish and other wildlife to leave the area.
- 15. **Sediment Disturbing Activities Time-of-Year Restriction for Category A and Category B Activities:**Sediment disturbing activities, which includes pile driving activities, are prohibited during the period April 1 through June 30 within all tidal waters of the Chesapeake Bay in Maryland and its tidal tributaries with salinity levels <6 parts per thousand for the protection of shortnose sturgeon during early life stages in these waters.
- 16. **Critical Habitat:** Any work proposed in designated or proposed critical habitat requires a case-by-case Category B review by the Corps. Current designated Critical Habitat within the State of Maryland includes:
 - a. **Potomac River** from the mouth of the Chesapeake Bay to the Little Falls Dam, including Breton Bay and St. Clements Bay;
 - b. Nanticoke River from the mouth of the Chesapeake Bay to the Route 313 bridge; and
 - c. Marshyhope Creek from the confluence with the Nanticoke River to the Route 318 bridge.
- 17. **Wild and Scenic Rivers:** No activity is authorized under the MDSPGP-6 that occurs in a component of the National Wild and Scenic River System, including rivers officially designated by Congress as study rivers for possible inclusion in the system, while such rivers are in an official study status, unless the appropriate Federal agency, with direct management responsibility for the river, has determined in writing that the proposed activity will not adversely affect any National Wild and Scenic River, including study rivers.

- Information on Wild and Scenic Rivers may be obtained from the appropriate Federal land management agency in the area (e.g., National Park Service, U. S. Forest Service, Bureau of Land Management, or FWS) or at https://www.rivers.gov/maryland.php.
- 18. Activities Affecting Structures or Works Built by the United States: If a MDSPGP-6 activity also requires review by, or permission from, the Corps pursuant to 33 U.S.C. 408 because it will alter or temporarily or permanently occupy or use a U.S. Army Corps of Engineers federally authorized Civil Works project (a "USACE project"), the prospective permittee must submit an application for Corps review under Category B MDSPGP-6. The application must include a statement confirming that the project proponent has submitted a written request for section 408 permission from, or review by, the Baltimore District Corps' office. An activity that requires section 408 permission and/or review is not authorized by MDSPGP-6 until the Corps issues the section 408 permission or completes its review to alter, occupy, or use the USACE project, and issues a written MDSPGP-6 verification.
- 19. **Federal Liability:** In issuing this permit, the Federal Government does not assume any liability for the following:
 - a. Damages to the permitted project, or uses thereof, as a result of other permitted or unpermitted activities or from natural causes;
 - b. Damages to the permitted project or uses thereof as a result of current or future activities undertaken by or on behalf of the United States in the public interest;
 - c. Damages to persons, property, or to other permitted or unpermitted activities or structures caused by the activity authorized by this permit;
 - d. Design or construction deficiencies associated with the permitted work; and
 - e. Damage claims associated with any future modification, suspension or revocation of the MDSPGP-6 or any specific MDSPGP-6 verification.
- 20. **Fills Within 100-Year Floodplain:** The activity must comply with applicable Federal Emergency Management Agency-approved State or local floodplain management requirements.
- 21. **Safety of Impoundment Structures:** To ensure that all impoundment structures are safely designed, the Corps may require non-Federal applicants to demonstrate that the structures comply with established State dam safety criteria or have been designed by qualified persons. The Corps may also require documentation that the design has been independently reviewed by similarly qualified persons, and appropriate modifications made to ensure safety.
- 22. **Migratory Birds and Bald and Golden Eagles:** The permittee is responsible for obtaining any "take" permits required under the FWS's regulations governing compliance with the Migratory Bird Treaty Act or the Bald and Golden Eagle Protection Act. The permittee should contact the appropriate local office of the FWS to determine if such "take" permits are required for a particular activity.
- 23. **Hazardous Wildlife Attractants On or Near Airports:** Permittees must consider the activity's effects on aviation safety and design a project so it does not create a wildlife hazard. All authorized activities that may attract hazardous wildlife shall be consistent with the siting criteria and land use practice recommendations stated in Section 1-3 of the Federal Aviation Administration Advisory Circular 150/5200-33. This document can be found at: http://www.faa.gov/documentLibrary/media/advisory_circular/150-5200-33B/150 5200 33b.pdf.
- 24. **Water Quality Certification:** Permittees must satisfy any conditions imposed by the State of Maryland and EPA, where applicable, in their Water Quality Certification for the MDSPGP-6 pursuant to Section 401 of the Clean Water Act. The Corps has submitted a request for a Water Quality Certification for all actions within

- the MDSPGP-6. This process is ongoing and seeking comment as stated within the Public Notice.
- 25. **Coastal Zone Management Consistency (CZM):** The Corps determined that all activities authorized under the MDSPGP-6 will be carried out in a manner consistent with the Coastal Zone Management Program pursuant to Section 307 of the Federal Coastal Zone Management Program of 1972, as amended. The Corps is currently requesting the State's concurrence or objection to the consistency statement.
- 26. Coastal Barrier Resources Act (CBRA): Federal funding for certain activities requiring Corps authorization may be prohibited within the established Coastal Barrier Resources System, which is a defined set of coastal barrier units located along the Atlantic, Gulf of Mexico, Great Lakes, U.S. Virgin Islands, and Puerto Rico coasts. Activities authorized under the MDSPGP-6 must comply with the CBRA. More detailed information can be found at: http://www.fws.gov/cbra.
- 27. **Designated Critical Resource Waters:** Any activity proposed in the designated National Estuarine Research Reserves, including wetlands adjacent to those waters must be reviewed by the Corps under a MDSPGP-6 Category B activity or other Department of the Army permit. The designated National Estuarine Research Reserves in Maryland are:
 - a. Jug Bay
 - b. Otter Point Creek
 - c. Monie Bay
- 28. **Avoidance and Minimization:** The activity must be designed and constructed to avoid and minimize adverse effects, both temporary and permanent, to waters of the United States to the maximum extent practicable at the project site (i.e., on-site). Mitigation in all its forms (avoiding, minimizing, rectifying, reducing or compensating for resource losses) will be required to the extent necessary to ensure that the adverse effects to the aquatic environment are minimal.
- 29. **Mitigation Standards:** The Corps will consider the following factors when determining appropriate and practicable mitigation necessary to ensure that the adverse effects on the aquatic environment are minimal and that the project is eligible for authorization under the MDSPGP-6:
 - a. Wetlands: Compensatory wetland mitigation at a minimum one-for-one ratio will be required for all wetland losses that exceed 5,000 square feet and require an application submittal for Corps authorization, unless the Corps determines in writing that either some other form of mitigation would be more environmentally appropriate or the adverse effects of the proposed activity are minimal, and provides a project-specific waiver of this requirement. For wetland losses of 5,000 square feet or less that require an application submittal for Corps authorization, the Corps may determine on a case-by-case basis that compensatory mitigation is required to ensure that the activity results in minimal adverse effects on the aquatic environment. Maintenance of previously authorized activities typically does not require mitigation. Since the likelihood of success is greater and the impacts to potentially valuable uplands are reduced, wetland restoration should be the first compensatory mitigation option considered.
 - b. Streams and Other Open Waters: Compensatory mitigation at a minimum one-for-one ratio will be required for permanent losses of streams or other open waters that exceed 200 linear feet and that require an application submittal for Corps authorization, unless the Corps determines in writing that either some other type of mitigation would be more appropriate or the adverse effects of the proposed activity are minimal, and provides a project-specific waiver of this requirement. This compensatory mitigation requirement may be satisfied through stream rehabilitation, stream enhancement (including enhancement of riparian buffers), or preservation, focusing on functional replacement, to ensure that the activity results in minimal adverse effects on the aquatic environment. In addition, compensatory mitigation plans for losses of streams and other open waters will normally include a requirement for the restoration or establishment, maintenance, and site protection of riparian areas next to open waters. Riparian buffer areas should consist of native species. The width of the required riparian area will address documented water quality or aquatic

habitat impact concerns. Typically, the riparian area will not be less than 35 feet wide on each side of the stream, but the Corps may require wider riparian areas to address documented water quality or habitat loss concerns. Furthermore, the Corps may determine that restoration or establishment of a riparian area along a single bank or shoreline is sufficient when it is not possible to establish a riparian area on both sides of a stream, or if the waterbody is a lake or coastal waters.

- c. <u>Conversion of Aquatic Resources</u>: Where certain functions and service of waters of the United States are permanently adversely affected by a regulated activity, such as discharges of dredged or fill material into waters of the United States that will convert a forested or scrub-shrub wetland in a permanently maintained utility line right-of-way, mitigation may be required to reduce the adverse environmental effects of the activity to the no more than minimal level.
- d. All compensatory mitigation projects provided to offset losses of aquatic resources must comply with the applicable provisions of 33 CFR Part 332.
- e. The applicant is responsible for proposing an appropriate compensatory mitigation option if compensatory mitigation is necessary to ensure that the activity results in minimal adverse effects on the aquatic environment. Applicants may propose the use of mitigation banks, in-lieu-fee programs, or separate permittee-responsible mitigation.
- f. When permittee-responsible mitigation is the proposed compensatory mitigation option, the applicant is responsible for submitting a compensatory mitigation plan. A conceptual or detailed mitigation plan may be used by the Corps to make the decision on the MDSPGP-6 verification request, but a final mitigation plan that addresses the applicable requirements of 33 CFR 332.4(c)(2) (14) must be approved by the Corps prior to the commencement of work in waters of the United States. The special conditions of the MDSPGP-6 verification must clearly indicate the party or parties responsible for the implementation, performance, and, if required, the long-term management of the permittee-responsible compensatory mitigation project.
- g. When mitigation bank or in-lieu fee program credits are the proposed option, the mitigation plan only needs to address the baseline conditions at the impact site and the number and resource type of credits to be provided. The special conditions of the MDSPGP-6 verification must either identify the specific mitigation bank or in-lieu fee program, or state that the specific mitigation bank or in lieu fee program used to provide the required compensatory mitigation must be approved by the Corps before the credits are secured and prior to the commencement of the work in waters of the United States.
- h. For losses of marine or estuarine resources, permittee-responsible compensatory mitigation may be environmentally preferable if there are no mitigation banks or in-lieu fee programs in the area that have marine or estuarine credits available for sale or transfer to the permittee.
- i. Compensatory mitigation will not be used to increase the impact thresholds allowed by the acreage limits of the MDSPGP-6. For example, if a Category B activity has an acreage limit of ½ acre loss, it cannot be used to authorize any project resulting in losses greater than ½ acre of waters of the United States, even if compensatory mitigation is provided that replaces or restores some of the impacted waters. However, compensatory mitigation can and should be used, as necessary, to ensure that a project already meeting the terms and conditions, including the acreage limits, also satisfies the minimal impact requirement associated with the MDSPGP-6.
- 30. **Work in Wetlands:** Heavy equipment working in wetlands shall be avoided if possible and, if required, soil and vegetation disturbance shall be minimized by using techniques such as timber mats, geotextile fabric, and vehicles with low-pressure tires. Temporary fill (e.g., access roads, cofferdams) in waters and wetlands authorized by the MDSPGP-6 shall be properly stabilized during use to prevent erosion. Temporary fill in wetlands shall be placed on geotextile fabric laid on the existing wetland grade.

31. Removal of Temporary Fill, Structures, and Mats:

- a. All temporary fills shall be removed in their entirety within 14 calendar days after the structure or fill is no longer needed for their authorized purpose, subject to any time-of-year restrictions, and no later than completion of project construction not to exceed twelve (12) months after commencing the temporary impacts.
- b. If time of year restrictions interfere with the removal of the fill or structures, the permittee must immediately contact the Corps and/or MDE for further instruction.
- c. Temporary fills and structures shall be disposed of at an upland site, suitably contained to prevent erosion and transport to a waterway or wetland.
- d. Temporary fill areas shall be restored to their original, pre-construction elevations and contours and revegetated with native wetland species. Temporary fill areas in streams shall be restored to original, pre-construction elevations and contours using native substrate materials.
- e. Category B review required: When temporary fills in waters of the United States will not be removed within the 12 month period, an application must be submitted and the activity reviewed by the Corps under a Category B or alternate permit review process. Compensatory mitigation may be required to offset any adverse temporal effects.
- f. The application must include a restoration plan showing how all temporary fills and structures will be removed and the area restored to pre-project conditions.
- 32. Erosion and Sediment Control: Adequate erosion and sediment control measures, practices, and devices, such as turbidity curtains in tidal waters, vegetated filter strips, geotextile silt fences, phased construction, or other devices or methods, shall be used to reduce erosion and retain sediment on-site during and after construction. Excavated materials from activities should be moved to upland areas and stabilized with straw bales, silt fence, or other erosion and sediment control measures to prevent reentry of soil into waters of the United States. These devices and methods shall be capable of (a) preventing erosion, (b) collecting sediment and suspended and floating materials, and (c) filtering fine sediment. Erosion and sediment control devices shall be removed when the work is complete and the site has been successfully stabilized. The sediment collected by these devices shall be removed and placed at an upland location, in a manner that will prevent its later erosion into a waterway or wetland. All exposed soil and other fills shall be permanently stabilized at the earliest practicable date. In-stream work that involves the stream bed shall be conducted "in the dry" whenever practicable. This should be accomplished using stream diversion devices, other than earthen or stone cofferdams. In addition, work in waters of the United States should be performed during periods of low-flow or no-flow, whenever practicable. The width of any temporary fill must be limited to the minimum necessary for temporary construction access.
- 33. Aquatic Life Movements: No activity may substantially block, impede or disrupt the necessary life-cycle movements of those species of aquatic life indigenous to the waterbody, including those species that normally migrate through, or spawn/nursery within the area (e.g., anadromous/catadromous fish); unless the activity's primary purpose is to impound water. Culverts placed in streams must be installed to maintain low flow conditions. A low flow channel must be maintained through any discharges placed for armoring across the channel so as to not to impede flow in the waterway and/or not to block or impede the movements of anadromous, estuarine, and resident fish.
- 34. **Countersinking Pipes and Culverts:** Culverted crossings of intermittent and perennial waterbodies must meet the following conditions:
 - a. Countersinking Culverts: Permanent culvert pipes that are greater than 36 inches in diameter and bridge/arch footers must be countersunk a minimum of 12 inches below the natural stream invert.
 Culverts measuring 36 inches or less in diameter must be countersunk a minimum 6 inches below the natural stream invert.

- b. Hydraulic opening: Culverts and pipes must be adequately sized to allow for the passage of ordinary high water with the countersinking and invert restrictions taken into account.
- c. Pipes on bedrock or above existing buried utility lines/pipes: If a permittee determines that countersinking a culvert in accordance with these conditions is not practicable due to bedrock or an existing buried utility line/pipe, documentation concerning site conditions and limitations, including photographic documentation showing bedrock condition; existing inlet and outlet elevations; cost and engineering factors; or other evidence must be submitted with the application. Permittees must also provide documentation of measures evaluated to minimize disruption of the movement of aquatic life, including but not limited to, the use of a bottomless pipe/culvert, bottomless utility vault, span (bridge) or other bottomless structure to cross the waterway, partial countersinking, constructing stone step pools, low rock weirs downstream, or alternative crossing locations that would allow for countersinking. Category A activities where no application is required
- d. Extensions of existing culverts: The countersinking requirements do not apply to extensions of existing culverts or pipes that are not depressed below the stream invert.
- e. Category B review required: When countersinking of the culvert is not practicable in accordance with the requirements above (except those culverts placed in streams on bedrock or over buried utility lines/pipes or existing culvert extensions), an application must be submitted and the activity reviewed under a Category B or alternate Corps permit procedures. The permittee must provide documentation of measures evaluated to minimize disruption of the movement of aquatic life as well as documentation of the cost, engineering factors, and site conditions that prohibit countersinking the pipe/culvert. Options that must be considered include the use of a bridge, bottomless pipe/culvert, or other bottomless structure to cross the waterway, partial countersinking, constructing stone step pools or low rock weirs downstream, or alternative crossing locations that would allow for countersinking. The application must include photographs documenting existing site conditions. The applicant may find it helpful to contact their regional fishery agency, National Marine Fisheries Service, Habitat Conservation Division, for recommendations about the measures to be taken to allow for migratory fish passage.

35. Water Crossings:

- a. All water crossings (e.g., utility lines and road crossings) must be constructed roughly perpendicular to waters of the United States, including streams and adjacent wetlands, except for instances where the existing on site conditions would require a diagonal crossing of the waterway. Where a utility line or access road is constructed parallel to a stream corridor, an undisturbed buffer shall be maintained between the utility line/access road and the waterway to avoid or minimize potential future impacts to waters of the United States. These potential impacts would include such issues as sewer line leaks or failures, future stream channel meandering, stream bank instability and failure, and right-of-way maintenance.
- b. Water crossings must be constructed "in the dry" whenever practicable. This should be accomplished by using stream diversion devices other than earthen or stone cofferdams.
- c. Equipment shall cross streams only at suitably constructed permanent or temporary crossings.
- d. The width of any temporary fill must be limited to the minimum necessary for temporary construction access.
- 36. **Discharge of Pollutants:** All activities that are authorized under the MDSPGP-6 that involve a discharge of dredged or fill material into waters of the United States shall be consistent with applicable water quality standards, effluent limitations, standards of performance, prohibitions, and pretreatment standards and

management practices established pursuant to the CWA (33 U.S.C. 1251 et. Seq.), and applicable State and local laws and regulations. No discharge of dredged or fill material in associated with this authorization may consist of unsuitable material such as trash, tires, debris, concrete with rebar, car bodies, asphalt, or any other material determined to be inappropriate by the Corps or MDE.

- 37. **Spawning Areas:** Activities, including structures and work in navigable waters of the United States or discharges of dredged or fill materials in fish and shellfish spawning or nursery areas during spawning seasons, shall be avoided. Impacts to these areas shall be avoided or minimized to the maximum extent practicable during all other times of year. Activities that result in the physical destruction (e.g., through excavation, dredging, mining, fill, or significant downstream sedimentation by substantial turbidity) of an important spawning/nursery area (as determined by National Marine Fisheries Service and/or FWS) are not authorized by this MDSPGP-6. The applicant may refer to Maryland Coastal Atlas website (https://dnr.maryland.gov/ccs/coastalatlas/Pages/default.aspx) or other reliable sources for this information.
- 38. **Beneficial Reuse of Dredge Material:** Applicant must identify the intent to use dredged material for fill activities within WOTUS at the proposed project site. Applicants must provide the exact location and quantities of dredge material placement within WOTUS. Material testing is required prior to placement and must comply with the Evaluation of Dredged Material Proposed for Discharge in waters of the U.S.-Testing Manual: Inland Testing Manual (https://www.epa.gov/sites/production/files/2015-08/documents/inland-testing-manual-0.pdf). At minimum, Tier 1 testing as outlined in Section 3.1 must be applied for all projects proposing beneficial reuse of dredge material within WOTUS. Any temporary storage of dredge material must be placed in uplands in accordance with federal, state, and local regulations.
- 39. **Waterfowl Breeding and Wintering Areas:** Discharges into breeding and wintering areas for migratory waterfowl shall be avoided to the maximum extent practicable. Information on the location of waterfowl breeding and wintering areas may be obtained from the Maryland Department of Natural Resources and the U.S. Fish and Wildlife Services.
- 40. **Environmental Values:** The permittee shall make every reasonable effort to construct or operate the work authorized under the MDSPGP-6 in a manner that maintains as many environmental values as practicable, and that avoids or minimizes any adverse impacts on existing fish, wildlife, and natural environmental values.
- 41. **Management of Water Flows:** Appropriate measures must be taken to maintain near normal downstream flows and to minimize flooding. Fill must be of materials and placed in a manner that will not be eroded by expected high flows. Appropriate measures must be taken to maintain near normal downstream flows and to minimize flooding. Fill must be of materials and placed in a manner that will not be eroded by expected high flows. The activity must not restrict or impede the passage of normal or high flows, unless the primary purpose of the activity is to impound water or manage high flows. Work should be accomplished by using stream diversion devices, other than earthen or stone cofferdams or causeways. The activity may alter the pre-construction course, condition, capacity, and location of open waters if it benefits the aquatic environment (e.g., stream restoration or relocation activities).
- 42. **Water Supply Intakes:** No discharge of dredged or fill material may occur in the proximity of a public water supply intake.
- 43. **Poured Concrete into Forms:** Activities that involve the discharge of poured concrete must be contained within cells or watertight forms until the concrete is set.
- 44. **Inspections:** The permittee shall permit the District Engineer or his authorized representative(s) to make periodic inspections at any time deemed necessary to ensure that the work is being performed in accordance with the terms and conditions of the MDSPGP-6. The District Engineer may also require post-construction engineering drawings (as-built plans) for completed work, and post-dredging survey drawings for any dredging work.

- 45. **Compliance Certification:** Every permittee who receives a written MDSPGP-6 verification from the Corps shall submit a signed Compliance Certification Form within 60 days following completion of the authorized work and any required mitigation (but not mitigation monitoring, which requires separate submittals). A signed Compliance Certification form will not be provided to applicants who receive a written Category A MDSPGP-6 verification from MDE. Failure to submit the Compliance Certification Form by the permittee could result in the Corps taking appropriate non-compliance enforcement action against the permit holder. A blank copy of the Compliance Certification Form will be provided to the permittee with the MDSPGP-6 verification. The completed form will include the following:
 - a. A statement that the authorized work either was or was not done in accordance with the MDSPGP-6 verification, including any general and/or specific conditions. If the activity was not done in accordance with the MDSPGP-6 verification, including any general and/or specific conditions and requirements, the permittee shall describe the specifics of the deviation from the authorized activity.
 - b. A statement that any required mitigation was or was not completed in accordance with the permit conditions. If the mitigation was not completed in accordance with the permit conditions, the permittee shall describe the specifics of the deviation from the permit conditions.
 - c. The signature of the permittee, certifying the completion of the work and compensatory mitigation.

For MDSPGP-6 permits verified by the Corps: After the project is completed, the certification shall be sent to the Baltimore District at the following e-mail address: nab-regulatory@usace.army.mil or the address below:

U. S. Army Corps of Engineers Baltimore District Attn: CENAB-OP-R 2 Hopkins Plaza Baltimore, Maryland 21201

46. **Transfer of MDSPGP-6 Verifications:** If the permittee sells the property associated with a MDSPGP-6 verification, the permittee may transfer the MDSPGP-6 verification to the new owner by submitting a letter to the Baltimore District Corps of Engineers office to validate the transfer. A copy of the MDSPGP-6 verification must be attached to the letter, and the letter must contain the following statement and signature:

"When the structures or work authorized by this MDSPGP-6 are still in existence at the time the property is transferred, the terms and conditions of this MDSPGP-6, including special conditions, will continue to be binding on the new owner(s) of the property. To validate the transfer of this MDSPGP-6 permit and the associated liabilities associated with compliance with its terms and conditions, have the transferee sign and date below."

(Transferee)	(Date)	

- 47. **Maintenance:** The permittee shall properly maintain the work or structure authorized by the MDSPGP-6 in good condition and in compliance with the terms and conditions of the MDSPGP-including maintenance to ensure public safety.
- 48. **Property Rights:** The MDSPGP-6 does not convey any property rights, either in real estate or material, or any exclusive privileges, nor does it authorize any injury to property or invasion of rights or any infringement of Federal, State, or local laws or regulations.
- 49. **Modification, Suspension and Revocation:** The MDSPGP-6, or any verification under it, may be either modified, suspended, or revoked, in whole or in part, pursuant to DA policies and procedures and any such action shall not be the basis for any claim for damages against the United States. The Corps will issue a public notice announcing any changes to the MDSPGP-6 when they occur; however, it is incumbent upon the

permittee to remain informed of any changes to the MDSPGP-6.

- 50. **Restoration:** The permittee, upon receipt of a notice of revocation of authorization under the MDSPGP-6, may be required to restore the wetland or waterway to its former condition, without expense to the United States and as directed by the Secretary of the Army or his authorized representative. If the permittee fails to comply with such a directive, the Secretary or his designee may restore the wetland or waterway to its former condition, by contract or otherwise, and recover the cost from the permittee.
- 51. **Special Conditions:** The Corps may impose special conditions on any project authorized under the MDSPGP-6, in cases where the Corps determines that special conditions are necessary to avoid or minimize adverse effects on the environment or on any other factor of the public interest. Failure to comply with all conditions of the authorization/ verification, including special conditions, will constitute a permit violation/unauthorized work and may subject the permittee to criminal, civil, or administrative penalties, and/or restoration.
- 52. **False or Incomplete Information:** In granting authorization pursuant to this permit, the Baltimore District will rely upon information and data provided by the permittee. If the Corps or MDE verifies the project under the MDSPGP-6 and subsequently discovers that it has relied on false, incomplete, or inaccurate information provided by the permittee, the MDSPGP-6 verification may be revoked, in whole or in part, and/or the United States may institute appropriate legal proceedings.
- 53. **Compliance:** Any activity performed in waters of the United States, including wetlands and navigable waters that is not in compliance with all the terms and conditions of the MDSPGP-6, constitutes unauthorized work and is subject to an enforcement action by the Corps of the EPA. Furthermore, the MDSPGP-6 does not delegate any Section 404 enforcement or regulatory authority.

VIII. DURATION OF AUTHORIZATION:

A. DURATION OF AUTHORIZATION:

1. DURATION OF MDSPGP-6 AUTHORIZATION AND EXPIRATION DATE:

Unless further modified, suspended, or revoked, this general permit will be in effect until five years from the effective date listed at the top of page 4. Upon expiration, it may be considered for renewal. Except as provided in Item 2 below, work authorized under this MDSPGP-6 must be completed before the MDSPGP-6 expires, is suspended, or revoked, whichever date occurs sooner. The Baltimore District will issue a public notice announcing any changes to the MDSPGP when they occur; however, it is incumbent upon permittees to remain informed of any changes to this MDSPGP-6. If this MDSPGP-6 is not modified or reissued within five years of its effective date, it automatically expires and becomes null and void. The Corps may re-evaluate the terms and conditions of this MDSPGPG-6 at any time it deems necessary to protect the public interest.

2. GRANDFATHER PROVISION FOR EXPIRING MDSPGP-6:

Activities authorized under this MDSPGP-6 that have commenced or are under contract to commence the work in reliance upon this authorization, will have twelve months from the date of this MDSPGP-6's expiration, modification, or revocation to complete the activity under the terms and conditions of this MDSPGP-6. The permittee must be able to document to the Corps satisfaction that the project was under construction or contract by the appropriate date.

B. PREVIOUSLY AUTHORIZED ACTIVITIES:

1. Activities that were completed based on a previous written authorization from the Corps for applications made prior to the effective date of the MDSPGP-6, shall remain authorized, as specified in their original project-specific verification, and need no further reverification.

- All activities that have received written project-specific verification under the MDSPGP-5, that
 have commenced or are under contract to commence the authorized work by September 30,
 2021, have 12 months from the expiration date of the MDSPGP-5 to complete the work
 under the terms and conditions of the MDSPGP-5.
- 3. If the work cannot be completed within 12 months from the expiration date of the MDSPGP-5, the project must receive written reauthorization under the MDSPGP-6 or alternate Corps permit review procedures.
- 4. Requests for modifications of previously authorized work under the MDSPGP-5 and/or special conditions are not grandfathered, and must be submitted in writing for written reauthorization under the MDSPGP-6 or alternate Corps permit review procedures.
- 5. Activities authorized pursuant to 33 CFR part 330.3 (activities occurring before certain dates) are not affected by the MDSPGP-6.

C. CHANGES TO STATE STATUTES, REGULATIONS, OR GENERAL PERMITS:

The Corps will review proposed changes to the State program statutes and regulations, including development of State general permits, to determine whether, and to what extent, the proposed changes will affect the MDSPGP-6. The Corps will determine whether or not to continue use of the MDSPGP-6 under the modified State statutes, regulations, or general permits based on the considerations outlined in 33 CFR 325.7(a). The Corps review may result in immediate suspension or revocation of the MDSPGP-6, in accordance with DA Regulations.

D. REPORTING AND EVALUATION:

- 1. Maryland Department of the Environment will provide annual reports with data and statistics to the Baltimore District Engineer describing its implementation of the MDSPGP-6. These reports shall include information on the types and numbers of activities authorized under the MDSPGP-6, including specific types and numbers of activities authorized under Categories A and B; the impacts authorized; evaluation times; mitigation required and completed; the results of compliance, monitoring, and enforcement activities; and other data, as required. These reports will be available to the public.
- 2. The Corps, in consultation with MDE and the resource agencies, shall review operational issues related to successful implementation of the MDSPGP-6 and shall coordinate and provide modifications to the operational procedures, and/or the MDSPGP-6, as appropriate.

E. MODIFICATION, SUSPENSION, OR REVOCATION:

The Corps District may suspend, modify, or revoke MDSPGP-6 authorization for any specific geographic area, class of activities, class of waters, or any case-specific verification under the MDSPGP-6, within the State of Maryland, by issuing a public notice or notifying the MDE and the permittee involved. The MDSPGP-6 will expire on September 30, 2026.

By Authority of the Secretary of Army:

John T. Litz Colonel, U.S. Army Commander and District Engineer